# The house price gap Analysis of house prices and earnings

From the Shelter policy library

February 2014

www.shelter.org.uk

© 2014 Shelter. All rights reserved. This document is only for your personal, non-commercial use. You may not copy, reproduce, republish, post, distribute, transmit or modify it in any way.

This document contains information and policies that were correct at the time of publication.



### Introduction

The media and many television programmes are awash with coverage of our housing market - especially changes in house prices. Indeed, the state of the market is often defined by house prices, the rate of change in price or various housing indices. Whilst this is a useful tool, it doesn't show the more important issue of affordability – i.e. the relationship between earnings and house prices and therefore what housing one can actually buy – and how this varies by area due to different housing markets.

To show how important this is, Shelter have undertaken data analysis on a local level. Shelter looked at average annual earnings<sup>1</sup> and average house prices<sup>2</sup> within each local authority from 1997 to 2012 (see methodology below). The analysis used the rate of increase within house prices and applied it to earnings in 1997 for every area. It then compared the actual earnings in 2012 to what the earnings would've been if they had risen at the same rate as house prices in every local area.

The analysis shows that house prices have vastly outstripped wages, leaving homes more unaffordable across the country. If wages had risen as fast as house prices had, an average couple with children would earn an *extra* £44,000 a year. An average single person in England would have an *extra* £29,000 on top of their salary while an average couple without children would have an *extra* £59,000.

On a local level, homes have become more unaffordable in every local authority since 1997 meaning that the problem is far from focussed on one area of the country. Increasing unaffordability will mean that more and more families are priced out of home ownership and unable to access social housing, left in unstable short term private lets unable to plan and put down roots.

Rising prices aren't translating in to enough extra supply of housing to satisfy current and future need. When you combine this with current government proposals to stimulate demand via Help to Buy, house prices are likely to continue to increase at an unsustainably high rate making the unaffordability problem worse.

With affordability continuing to worsen, buyers may over-extend themselves meaning their mortgage repayments may be higher and more susceptible to interest rate rises which are inevitable over the coming years.

The affordability issue does not only impact on those wanting to own their own home either. As more and more people are priced out of ownership and so remain trapped in the rental market, the increased demand may lead to higher rental costs too. If rents rise at a faster rate than wages within this market also, people may have to turn to the government to help, putting further pressure on the welfare budget. Moreover, being priced out of the market means more young adults continue to live in their family home – now 26 percent of people aged between 20 and 34 (3.3 million people) live with their parents, an increase of 25 percent since 1996<sup>3</sup>.

This report provides new evidence of the housing crisis in England. Unaffordability is increasing in every local authority meaning people are potentially either priced out, over-stretching themselves or trapped in unaffordable renting.

<sup>&</sup>lt;sup>1</sup> ASHE Earnings by workplace analysis Table 7.1

<sup>&</sup>lt;sup>2</sup> DCLG Table 581 (uses Land Registry Data)

<sup>&</sup>lt;sup>3</sup> ONS – Young adults living with parents, 2013.

## Key findings

- House prices have risen faster than wages meaning homes are more unaffordable today than in 1997.
- This is an issue in all local authorities across England and is not restricted to a particular part of the country.
- A couple with children in England would earn an extra £44,000 if wages had risen as fast as house prices have.
- While homes have become more unaffordable in every local authority in England, there is wide variation in severity. For example, an average family in Westminster would have an extra £158,000 on top of their salary if wages had risen at the same rate as house prices, while a family in Burnley would have an extra £15,000.
- As house prices have risen at a higher rate in London and the South East, the gap between actual earnings and housing-inflated earnings is larger in these areas. There are also high house prices in the South West with pockets of extremely high house prices relative to wages in the North.

## Methodology

Shelter's analysis uses the mean house price increase in each local authority from quarter three in 1996 to quarter three in 2012. It also uses mean weekly gross earnings data – aggregated to an annual figure - from 1997 to  $2012^4$ .

The rate of change in mean house prices by each local authority is then applied to the mean earnings data of the same local authority. It then compares the actual earnings level in 2012 with the earnings level calculated using the house price inflation to show the extra earnings or 'gap'<sup>5</sup>.

The analysis uses mean house price data by district from the Department for Communities and Local Government Live Table 581 (using Land Registry data) and gross weekly pay (from which annual earnings can be calculated) for all employee jobs from Annual Survey of Hours and Earnings (ONS, Table 7.1, workplace analysis).

To estimate the impact on different types of household, a simple ratio-weight has been applied. For single households, no weight has been applied as a single salary is used to estimate that household's income. For couples without children, the gap between actual earnings and housing-inflated earnings has been doubled, assuming both individuals are working full time. For couples with children, the gap between actual earnings and housing-inflated earnings by 50 percent assuming that there would be a need to provide some childcare and one partner would work part time.

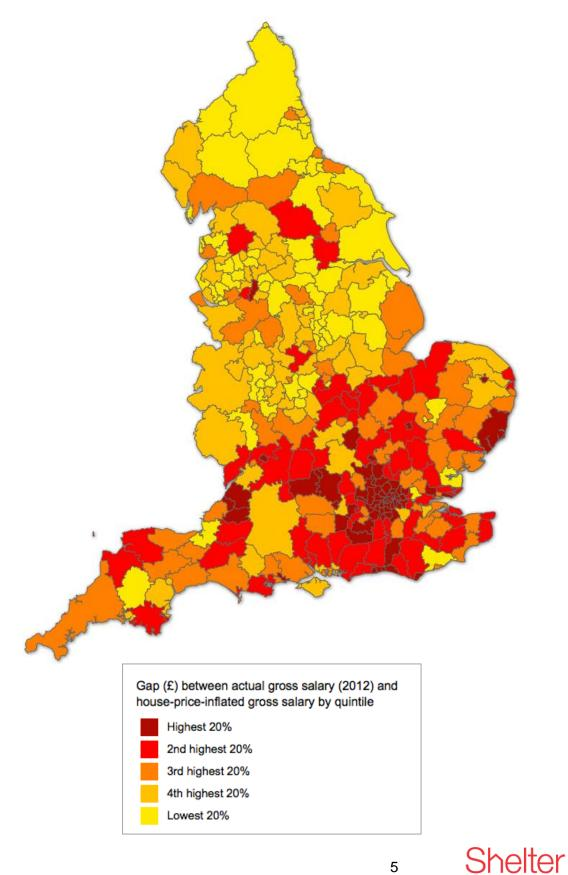
<sup>&</sup>lt;sup>5</sup> Where the mean value for earnings was not available, the median was used. This change in methodology only occurred for two local authorities – North East Derbyshire and Ribble Valley – for 2012 data.



<sup>&</sup>lt;sup>4</sup> The Annual Survey of Hours and Earnings (ASHE) that records earnings data takes a first sample in January and a subsequent survey in April of each year. The reference point for the ASHE data is April and so works on a financial year basis using HMRC and PAYE data. We felt that it was appropriate to take the mid-point of this financial year (i.e. Q3 in 1996) as the starting point for our house price inflation analysis.

## **Main Results**

#### Couples with children



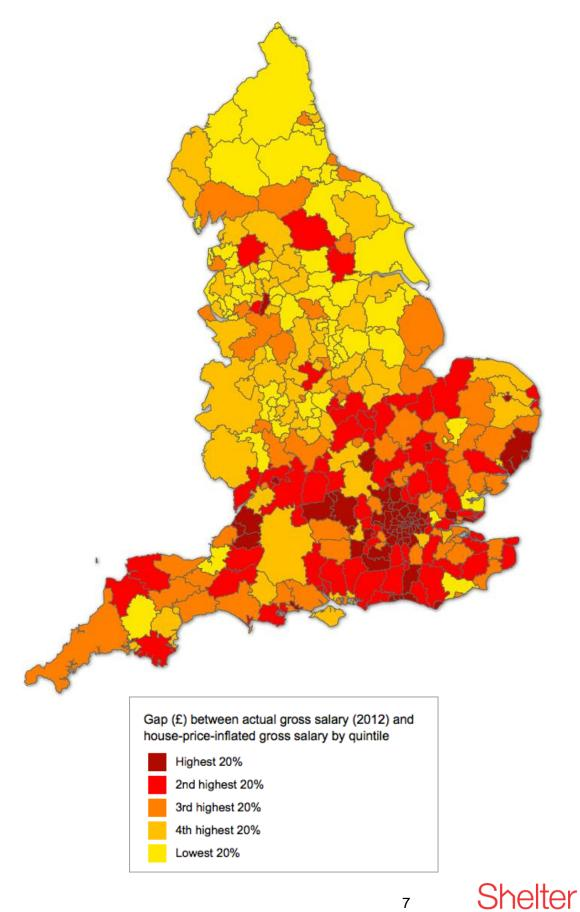
5

|   |                    |  | Couples with childre                      | en      |      |
|---|--------------------|--|---|---------|------|
| Local Authority                             | Region             | Actual<br>earnings / year<br>(£, 2012) | Housing-inflated<br>earnings<br>(£, 2012) | Gap (£) | Rank |
| Westminster                                 | London             | 61,792                                 | 219,854                                   | 158,062 | 1    |
| Hackney                                     | London             | 46,956                                 | 197,885                                   | 150,929 | 2    |
| City of London                              | London             | 87,844                                 | 233,803                                   | 145,959 | 3    |
| Hammersmith and<br>Fulham<br>Kensington and | London             | 50,762                                 | 181,169                                   | 130,407 | 4    |
| Chelsea                                     | London             | 47,954                                 | 157,243                                   | 109,289 | 5    |
| Camden                                      | London             | 57,931                                 | 167,201                                   | 109,270 | 6    |
| Southwark                                   | London             | 56,909                                 | 154,104                                   | 97,195  | 7    |
| Lambeth                                     | London             | 54,194                                 | 148,815                                   | 94,621  | 8    |
| Brent                                       | London             | 37,518                                 | 130,590                                   | 93,072  | 9    |
| Wandsworth                                  | London             | 40,973                                 | 132,142                                   | 91,168  | 10   |
| Islington                                   | London             | 61,643                                 | 151,531                                   | 89,888  | 11   |
| Newham                                      | London             | 39,640                                 | 122,668                                   | 83,029  | 12   |
| Lewisham                                    | London             | 36,512                                 | 117,075                                   | 80,564  | 13   |
| Ealing                                      | London             | 41,597                                 | 121,375                                   | 79,778  | 14   |
| Haringey                                    | London             | 39,788                                 | 118,250                                   | 78,462  | 15   |
| Hounslow                                    | London             | 49,117                                 | 126,114                                   | 76,997  | 16   |
| Elmbridge                                   | South<br>East      | 44,203                                 | 119,257                                   | 75,055  | 17   |
| Tower Hamlets                               | London             | 75,247                                 | 150,112                                   | 74,866  | 18   |
| Watford                                     | East of<br>England | 33,220                                 | 104,378                                   | 71,157  | 19   |
| Brighton and<br>Hove UA                     | South<br>East      | 35,045                                 | 105,812                                   | 70,767  | 20   |

House prices have risen at a faster rate than wages across the country meaning homes are more unaffordable in every local authority. The most severe cases in which house prices have risen much faster than local wages are found in London and the South East where 19 of the top 20 (in terms of earnings gap) were located.

Six local authorities have an earnings gap of over £100,000 indicating how fast house prices have risen above local wages in these areas. The largest gap can be found in Westminster where couples with children would've had an extra £158,000 on top of their salary if wages had risen in line with house prices. Even those authorities towards the bottom of the table in terms of gap size – Burnley, Bolsover and Bromsgrove, for example – would have had substantial increases in household salary - £15,000, £18,000 and £21,000, respectively.

#### Single households



7

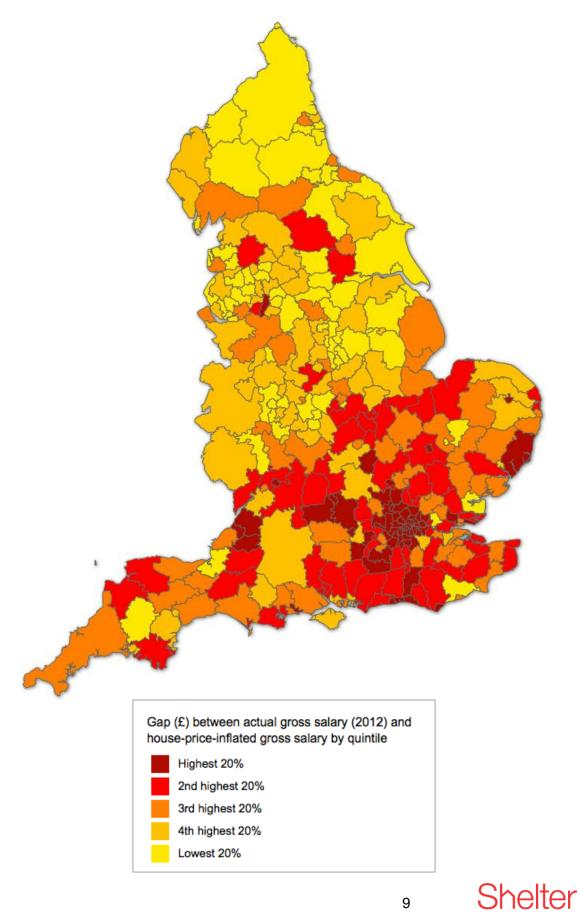
|   |                    |  | Single households                         |         |      |
|---|--------------------|--|---|---------|------|
| Local<br>Authority                          | Region             | Actual<br>earnings / year<br>(£, 2012) | Housing-inflated<br>earnings<br>(£, 2012) | Gap (£) | Rank |
| Westminster                                 | London             | 41,194                                 | 146,569                                   | 105,375 | 1    |
| Hackney                                     | London             | 31,304                                 | 131,924                                   | 100,620 | 2    |
| City of London                              | London             | 58,562                                 | 155,868                                   | 97,306  | 3    |
| Hammersmith<br>and Fulham<br>Kensington and | London             | 33,842                                 | 120,779                                   | 86,938  | 4    |
| Chelsea                                     | London             | 31,970                                 | 104,829                                   | 72,859  | 5    |
| Camden                                      | London             | 38,620                                 | 111,467                                   | 72,847  | 6    |
| Southwark                                   | London             | 37,939                                 | 102,736                                   | 64,797  | 7    |
| Lambeth                                     | London             | 36,130                                 | 99,210                                    | 63,080  | 8    |
| Brent                                       | London             | 25,012                                 | 87,060                                    | 62,048  | 9    |
| Wandsworth                                  | London             | 27,316                                 | 88,095                                    | 60,779  | 10   |
| Islington                                   | London             | 41,096                                 | 101,021                                   | 59,925  | 11   |
| Newham                                      | London             | 26,426                                 | 81,779                                    | 55,353  | 12   |
| Lewisham                                    | London             | 24,341                                 | 78,050                                    | 53,709  | 13   |
| Ealing                                      | London             | 27,732                                 | 80,917                                    | 53,185  | 14   |
| Haringey                                    | London             | 26,525                                 | 78,833                                    | 52,308  | 15   |
| Hounslow                                    | London             | 32,744                                 | 84,076                                    | 51,331  | 16   |
| Elmbridge                                   | South<br>East      | 29,468                                 | 79,505                                    | 50,036  | 17   |
| Tower Hamlets                               | London             | 50,164                                 | 100,075                                   | 49,910  | 18   |
| Watford                                     | East of<br>England | 22,147                                 | 69,585                                    | 47,438  | 19   |
| Brighton and<br>Hove UA                     | South<br>East      | 23,364                                 | 70,541                                    | 47,178  | 20   |

As the methodology used is a simple ratio-weighting to distinguish between single, couples and couples with children households, the tables, in terms of rank, are identical. As a result, London and the South East have the most severe cases again as house prices have risen much faster than local wages.

Two local authorities (Westminster and Hackney) have an earnings gap of over  $\pounds$ 100,000 – an extra  $\pounds$ 100,000 on an individual's salary shows how far this gap is.

The largest gap can be found in Westminster where an individual would have had an extra  $\pounds 105,000$  on top of their salary if wages had risen in line with house prices. Even those authorities towards the bottom of the table in terms of gap size – St Helens, Scarborough and Sedgemoor, for example - would've had substantial increases in salary -  $\pounds 10,000$ ,  $\pounds 14,000$  and  $\pounds 16,000$ , respectively.

#### Couples without children



9

|                           |                    |  | Couple without child                      | ren     |      |
|---------------------------|--------------------|--|---|---------|------|
| Local Authority           | Region             | Actual<br>earnings / year<br>(£, 2012) | Housing-inflated<br>earnings<br>(£, 2012) | Gap (£) | Rank |
| Westminster               | London             | 82,389                                 | 293,138                                   | 210,749 | 1    |
| Hackney                   | London             | 62,608                                 | 263,847                                   | 201,239 | 2    |
| City of London            | London             | 117,125                                | 311,737                                   | 194,612 | 3    |
| Hammersmith<br>and Fulham | London             | 67,683                                 | 241,559                                   | 173,876 | 4    |
| Kensington and<br>Chelsea | London             | 63,939                                 | 209,658                                   | 145,719 | 5    |
| Camden                    | London             | 77,241                                 | 222,934                                   | 145,694 | 6    |
| Southwark                 | London             | 75,878                                 | 205,472                                   | 129,593 | 7    |
| Lambeth                   | London             | 72,259                                 | 198,420                                   | 126,161 | 8    |
| Brent                     | London             | 50,024                                 | 174,120                                   | 124,096 | 9    |
| Wandsworth                | London             | 54,631                                 | 176,189                                   | 121,558 | 10   |
| Islington                 | London             | 82,191                                 | 202,042                                   | 119,850 | 11   |
| Newham                    | London             | 52,853                                 | 163,558                                   | 110,705 | 12   |
| Lewisham                  | London             | 48,682                                 | 156,101                                   | 107,418 | 13   |
| Ealing                    | London             | 55,463                                 | 161,834                                   | 106,370 | 14   |
| Haringey                  | London             | 53,050                                 | 157,666                                   | 104,616 | 15   |
| Hounslow                  | London             | 65,489                                 | 168,152                                   | 102,663 | 16   |
| Elmbridge                 | South<br>East      | 58,937                                 | 159,010                                   | 100,073 | 17   |
| Tower Hamlets             | London             | 100,329                                | 200,150                                   | 99,821  | 18   |
| Watford                   | East of<br>England | 44,294                                 | 139,170                                   | 94,876  | 19   |
| Brighton and<br>Hove UA   | South<br>East      | 46,727                                 | 141,083                                   | 94,356  | 20   |

As the methodology used is a simple ratio-weighting to distinguish between single, couples and couples with children households, the tables, in terms of rank, are identical.

Looking at the top 20 hotspots where local house prices have risen much faster than local wages compared to the rest of the country, 17 local authorities would have couples without children earning over £100,000 on top of the existing salary. Indeed, the top two authorities have the gap at double this – over £200,000.

Those authorities towards the bottom end of the table would also have substantial increases to household salary. For example, Rossendale, Rother and Rotherham would have an extra £28,000, £29,000 and £30,000, respectively, on top of their existing salary.

#### Top five areas from each region

| East             | Midlands         |                  | Single household                          |   |            | Couples without children                  |   |            | Couples with children                     |   |            |
|------------------|------------------|------------------|---|---|------------|---|---|------------|---|---|------------|
| Local Authority  | National<br>rank | Regional<br>rank | Actual<br>earnings<br>/ year (£,<br>2012) | Housing-<br>inflated<br>earnings<br>(£, 2012) | Gap<br>(£) | Actual<br>earnings<br>/ year (£,<br>2012) | Housing-<br>inflated<br>earnings<br>(£, 2012) | Gap<br>(£) | Actual<br>earnings<br>/ year (£,<br>2012) | Housing-<br>inflated<br>earnings<br>(£, 2012) | Gap<br>(£) |
| East             |                  |                  |   |   |            |   |   |            |   |   |            |
| Northamptonshire | 86               | 1                | 18,762                                    | 47,145  | 28,384     | 37,523                                    | 94,291  | 56,767     | 28,142                                    | 70,718  | 42,576     |
| Corby            | 90               | 2                | 22,792                                    | 50,481  | 27,690     | 45,583                                    | 100,962                                       | 55,379     | 34,187                                    | 75,722  | 41,534     |
| Blaby            | 91               | 3                | 24,123                                    | 51,700  | 27,577     | 48,246                                    | 103,400                                       | 55,155     | 36,184                                    | 77,550  | 41,366     |
| Wellingborough   | 94               | 4                | 22,058                                    | 49,177  | 27,119     | 44,117                                    | 98,354  | 54,237     | 33,088                                    | 73,765  | 40,678     |
| Daventry         | 111              | 5                | 23,530                                    | 48,997  | 25,467     | 47,060                                    | 97,994  | 50,934     | 35,295                                    | 73,495  | 38,200     |

| East               | East of England  |                  |   | gle househo                                   | ld         | Couples without children                  |   |            | Couples with children                     |   |            |
|--------------------|------------------|------------------|---|---|------------|---|---|------------|---|---|------------|
| Local<br>Authority | National<br>rank | Regional<br>rank | Actual<br>earnings<br>/ year (£,<br>2012) | Housing-<br>inflated<br>earnings<br>(£, 2012) | Gap<br>(£) | Actual<br>earnings<br>/ year (£,<br>2012) | Housing-<br>inflated<br>earnings<br>(£, 2012) | Gap<br>(£) | Actual<br>earnings<br>/ year (£,<br>2012) | Housing-<br>inflated<br>earnings<br>(£, 2012) | Gap<br>(£) |
| Watford            | 19               | 1                | 22,147                                    | 69,585  | 47,438     | 44,294                                    | 139,170                                       | 94,876     | 33,220                                    | 104,378                                       | 71,157     |
| Cambridge          | 28               | 2                | 27,966                                    | 68,980  | 41,014     | 55,931                                    | 137,960                                       | 82,029     | 41,948                                    | 103,470                                       | 61,521     |
| St Albans          | 29               | 3                | 24,029                                    | 64,767  | 40,737     | 48,058                                    | 129,533                                       | 81,475     | 36,044                                    | 97,150  | 61,106     |
| Luton UA           | 34               | 4                | 22,870                                    | 60,746  | 37,877     | 45,739                                    | 121,492                                       | 75,753     | 34,304                                    | 91,119  | 56,815     |
| Three Rivers       | 39               | 5                | 28,460                                    | 65,257  | 36,797     | 56,919                                    | 130,514                                       | 73,594     | 42,689                                    | 97,885  | 55,196     |



| L                         | ondon            |                  | Single household                          |   |         | Couples without children                  |   |         | Couples with children                     |   |         |
|---------------------------|------------------|------------------|---|---|---------|---|---|---------|---|---|---------|
| Local<br>Authority        | National<br>rank | Regional<br>rank | Actual<br>earnings<br>/ year (£,<br>2012) | Housing-<br>inflated<br>earnings<br>(£, 2012) | Gap (£) | Actual<br>earnings<br>/ year (£,<br>2012) | Housing-<br>inflated<br>earnings<br>(£, 2012) | Gap (£) | Actual<br>earnings<br>/ year (£,<br>2012) | Housing-<br>inflated<br>earnings<br>(£, 2012) | Gap (£) |
| Westminster               | 1                | 1                | 41,194                                    | 146,569                                       | 105,375 | 82,389                                    | 293,138                                       | 210,749 | 61,792                                    | 219,854                                       | 158,062 |
| Hackney                   | 2                | 2                | 31,304                                    | 131,924                                       | 100,620 | 62,608                                    | 263,847                                       | 201,239 | 46,956                                    | 197,885                                       | 150,929 |
| City of<br>London         | 3                | 3                | 58,562                                    | 155,868                                       | 97,306  | 117,125                                   | 311,737                                       | 194,612 | 87,844                                    | 233,803                                       | 145,959 |
| Hammersmith<br>and Fulham | 4                | 4                | 33,842                                    | 120,779                                       | 86,938  | 67,683                                    | 241,559                                       | 173,876 | 50,762                                    | 181,169                                       | 130,407 |
| Kensington and Chelsea    | 5                | 5                | 31,970                                    | 104,829                                       | 72,859  | 63,939                                    | 209,658                                       | 145,719 | 47,954                                    | 157,243                                       | 109,289 |

| Ν                      | North East       |                  |   | Single household                              |            |   | Couples without children                      |            |   | Couples with children                         |            |  |
|------------------------|------------------|------------------|---|---|------------|---|---|------------|---|---|------------|--|
| Local<br>Authority     | National<br>rank | Regional<br>rank | Actual<br>earnings<br>/ year (£,<br>2012) | Housing-<br>inflated<br>earnings<br>(£, 2012) | Gap<br>(£) | Actual<br>earnings<br>/ year (£,<br>2012) | Housing-<br>inflated<br>earnings<br>(£, 2012) | Gap<br>(£) | Actual<br>earnings<br>/ year (£,<br>2012) | Housing-<br>inflated<br>earnings<br>(£, 2012) | Gap<br>(£) |  |
| Redcar and             |                  |                  |   |   |            |   |   |            |   |   |            |  |
| Cleveland              |                  |                  |   |   |            |   |   |            |   |   |            |  |
| UA                     | 139              | 1                | 19,568                                    | 43,849  | 24,281     | 39,135                                    | 87,698  | 48,563     | 29,351                                    | 65,774  | 36,422     |  |
| Hartlepool             |                  |                  |   |   |            |   |   |            |   |   |            |  |
| UA                     | 159              | 2                | 21,627                                    | 44,946  | 23,319     | 43,254                                    | 89,892  | 46,639     | 32,440                                    | 67,419  | 34,979     |  |
| Newcastle<br>upon Tyne | 163              | 3                | 23,780                                    | 46,917  | 23,137     | 47,559                                    | 93,834  | 46,274     | 35,669                                    | 70,375  | 34,706     |  |
| North                  |                  |                  |   |   |            |   |   |            |   |   |            |  |
| Tyneside               | 259              | 4                | 23,832                                    | 41,546  | 17,714     | 47,663                                    | 83,091  | 35,428     | 35,747                                    | 62,318  | 26,571     |  |
| Stockton-on-           |                  |                  |   |   |            |   |   |            |   |   |            |  |
| Tees UA                | 266              | 5                | 22,703                                    | 39,972  | 17,269     | 45,406                                    | 79,944  | 34,538     | 34,055                                    | 59,958  | 25,904     |  |



| N                  | North West       |                  |   | Single household                              |            |   | Couples without children                      |            |   | Couples with children                         |            |  |
|--------------------|------------------|------------------|---|---|------------|---|---|------------|---|---|------------|--|
| Local<br>Authority | National<br>rank | Regional<br>rank | Actual<br>earnings<br>/ year (£,<br>2012) | Housing-<br>inflated<br>earnings<br>(£, 2012) | Gap<br>(£) | Actual<br>earnings<br>/ year (£,<br>2012) | Housing-<br>inflated<br>earnings<br>(£, 2012) | Gap<br>(£) | Actual<br>earnings<br>/ year (£,<br>2012) | Housing-<br>inflated<br>earnings<br>(£, 2012) | Gap<br>(£) |  |
| Manchester         | 50               | 1                | 26,754                                    | 60,518  | 33,764     | 53,508                                    | 121,036                                       | 67,528     | 40,131                                    | 90,777  | 50,646     |  |
| Trafford           | 78               | 2                | 25,007                                    | 54,690  | 29,683     | 50,014                                    | 109,380                                       | 59,366     | 37,510                                    | 82,035  | 44,525     |  |
| Ribble Valley      | 112              | 3                | 21,216                                    | 46,649  | 25,433     | 42,432                                    | 93,297  | 50,865     | 31,824                                    | 69,973  | 38,149     |  |
| Wirral             | 131              | 4                | 19,448                                    | 43,953  | 24,505     | 38,896                                    | 87,906  | 49,010     | 29,172                                    | 65,929  | 36,757     |  |
| South<br>Lakeland  | 162              | 5                | 20,301                                    | 43,466  | 23,165     | 40,602                                    | 86,932  | 46,330     | 30,451                                    | 65,199  | 34,748     |  |

| ;                          | South East       |                  |   | Single household                              |            |   | Couples without children                      |         |   | Couples with children                         |            |  |
|----------------------------|------------------|------------------|---|---|------------|---|---|---------|---|---|------------|--|
| Local<br>Authority         | National<br>rank | Regional<br>rank | Actual<br>earnings<br>/ year (£,<br>2012) | Housing-<br>inflated<br>earnings<br>(£, 2012) | Gap<br>(£) | Actual<br>earnings<br>/ year (£,<br>2012) | Housing-<br>inflated<br>earnings<br>(£, 2012) | Gap (£) | Actual<br>earnings<br>/ year (£,<br>2012) | Housing-<br>inflated<br>earnings<br>(£, 2012) | Gap<br>(£) |  |
| Elmbridge                  | 17               | 1                | 29,468                                    | 79,505  | 50,036     | 58,937                                    | 159,010                                       | 100,073 | 44,203                                    | 119,257                                       | 75,055     |  |
| Brighton<br>and Hove<br>UA | 20               | 2                | 23,364                                    | 70,541  | 47,178     | 46,727                                    | 141,083                                       | 94,356  | 35,045                                    | 105,812                                       | 70,767     |  |
| Slough UA                  | 22               | 3                | 33,030                                    | 77,085  | 44,055     | 66,061                                    | 154,170                                       | 88,109  | 49,546                                    | 115,627                                       | 66,082     |  |
| Guildford                  | 26               | 4                | 28,564                                    | 70,869  | 42,305     | 57,127                                    | 141,737                                       | 84,610  | 42,845                                    | 106,303                                       | 63,457     |  |
| Oxford                     | 36               | 5                | 27,056                                    | 64,444  | 37,388     | 54,111                                    | 128,888                                       | 74,776  | 40,583                                    | 96,666  | 56,082     |  |



| Soι                                   | th West          |                  | Single household                          |   |            | Couples without children                  |   |            | Couples with children                     |   |            |
|---------------------------------------|------------------|------------------|---|---|------------|---|---|------------|---|---|------------|
| Local<br>Authority                    | National<br>rank | Regional<br>rank | Actual<br>earnings<br>/ year (£,<br>2012) | Housing-<br>inflated<br>earnings<br>(£, 2012) | Gap<br>(£) | Actual<br>earnings<br>/ year (£,<br>2012) | Housing-<br>inflated<br>earnings<br>(£, 2012) | Gap<br>(£) | Actual<br>earnings<br>/ year (£,<br>2012) | Housing-<br>inflated<br>earnings<br>(£, 2012) | Gap<br>(£) |
| Cheltenham                            | 27               | 1                | 24,346                                    | 65,736  | 41,389     | 48,693                                    | 131,472                                       | 82,779     | 36,520                                    | 98,604  | 62,084     |
| Christchurch                          | 46               | 2                | 23,873                                    | 58,523  | 34,650     | 47,746                                    | 117,047                                       | 69,300     | 35,810                                    | 87,785  | 51,975     |
| Bristol, City of<br>UA                | 55               | 3                | 25,995                                    | 58,076  | 32,081     | 51,990                                    | 116,152                                       | 64,162     | 38,992                                    | 87,114  | 48,122     |
| Bath and North<br>East Somerset<br>UA | 56               | 4                | 23,904                                    | 55,911  | 32,007     | 47,809                                    | 111,822                                       | 64,013     | 35,857                                    | 83,866  | 48,010     |
| South<br>Gloucestershire              |                  |                  |   | , , , , , , , , , , , , , , , , , , ,         |            | ,   | ,   | ,          | ,   | ,   |            |
| UA                                    | 60               | 5                | 21,486                                    | 53,116  | 31,630     | 42,973                                    | 106,232                                       | 63,259     | 32,230                                    | 79,674  | 47,445     |

| We                 | West Midlands    |                  |   | Single household                              |            |   | Couples without children                      |            |   | Couples with children                         |            |  |
|--------------------|------------------|------------------|---|---|------------|---|---|------------|---|---|------------|--|
| Local<br>Authority | National<br>rank | Regional<br>rank | Actual<br>earnings<br>/ year (£,<br>2012) | Housing-<br>inflated<br>earnings<br>(£, 2012) | Gap<br>(£) | Actual<br>earnings<br>/ year (£,<br>2012) | Housing-<br>inflated<br>earnings<br>(£, 2012) | Gap<br>(£) | Actual<br>earnings<br>/ year (£,<br>2012) | Housing-<br>inflated<br>earnings<br>(£, 2012) | Gap<br>(£) |  |
| Stratford-on-      | 100              |                  |   |   |            |   |   |            |   |   |            |  |
| Avon               | 136              | 1                | 25,854                                    | 50,246  | 24,391     | 51,709                                    | 100,492                                       | 48,783     | 38,782                                    | 75,369  | 36,587     |  |
| Tamworth           | 167              | 2                | 20,015                                    | 42,973  | 22,958     | 40,030                                    | 85,945  | 45,915     | 30,022                                    | 64,459  | 34,437     |  |
| Staffordshire      |                  |                  |   |   |            |   |   |            |   |   |            |  |
| Moorlands          | 186              | 3                | 20,540                                    | 42,475  | 21,935     | 41,080                                    | 84,950  | 43,870     | 30,810                                    | 63,712  | 32,902     |  |
| Wyre Forest        | 192              | 4                | 17,425                                    | 39,129  | 21,704     | 34,850                                    | 78,259  | 43,408     | 26,138                                    | 58,694  | 32,556     |  |
| Wychavon           | 193              | 5                | 19,952                                    | 41,634  | 21,682     | 39,905                                    | 83,269  | 43,364     | 29,929                                    | 62,452  | 32,523     |  |



| Yorkshire          | Yorkshire and the Humber |                  |   | Single household                              |            |   | Couples without children                      |            |   | Couples with children                         |            |  |
|--------------------|--------------------------|------------------|---|---|------------|---|---|------------|---|---|------------|--|
| Local<br>Authority | National<br>rank         | Regional<br>rank | Actual<br>earnings<br>/ year (£,<br>2012) | Housing-<br>inflated<br>earnings<br>(£, 2012) | Gap<br>(£) | Actual<br>earnings<br>/ year (£,<br>2012) | Housing-<br>inflated<br>earnings<br>(£, 2012) | Gap<br>(£) | Actual<br>earnings<br>/ year (£,<br>2012) | Housing-<br>inflated<br>earnings<br>(£, 2012) | Gap<br>(£) |  |
| Harrogate          | 120                      | 1                | 20,275                                    | 45,387  | 25,112     | 40,550                                    | 90,775  | 50,225     | 30,412                                    | 68,081  | 37,669     |  |
| Selby              | 129                      | 2                | 24,482                                    | 49,066  | 24,584     | 48,963                                    | 98,132  | 49,169     | 36,722                                    | 73,599  | 36,877     |  |
| Richmondshire      | 135                      | 3                | 19,240                                    | 43,661  | 24,421     | 38,480                                    | 87,322  | 48,842     | 28,860                                    | 65,491  | 36,631     |  |
| Sheffield          | 172                      | 4                | 23,369                                    | 45,890  | 22,521     | 46,738                                    | 91,780  | 45,042     | 35,053                                    | 68,835  | 33,781     |  |
| York UA            | 179                      | 5                | 23,436                                    | 45,786  | 22,350     | 46,873                                    | 91,573  | 44,700     | 35,155                                    | 68,679  | 33,525     |  |



#### Full results by region

| East Midlands            | 5                                 | Single                                 | household                                     |            | Couples w                              | ithout child                                  | ren        | Couples                                   | s with childr                                 | en         |
|--------------------------|-----------------------------------|--|---|------------|--|---|------------|---|---|------------|
| Local Authority          | Rank<br>of gap<br>(out of<br>325) | Actual<br>earnings /<br>year (£, 2012) | Housing-<br>inflated<br>earnings<br>(£, 2012) | Gap<br>(£) | Actual<br>earnings /<br>year (£, 2012) | Housing-<br>inflated<br>earnings<br>(£, 2012) | Gap<br>(£) | Actual<br>earnings /<br>year (£,<br>2012) | Housing-<br>inflated<br>earnings<br>(£, 2012) | Gap<br>(£) |
| Amber Valley             | 215                               | 24,346                                 | 44,890  | 20,543     | 48,693                                 | 89,780  | 41,087     | 36,520                                    | 67,335  | 30,815     |
| Ashfield                 | 267                               | 23,925                                 | 41,191  | 17,266     | 47,850                                 | 82,382  | 34,531     | 35,888                                    | 61,786  | 25,899     |
| Bassetlaw                | 255                               | 22,298                                 | 40,219  | 17,921     | 44,595                                 | 80,437  | 35,842     | 33,446                                    | 60,328  | 26,881     |
| Blaby                    | 91                                | 24,123                                 | 51,700  | 27,577     | 48,246                                 | 103,400                                       | 55,155     | 36,184                                    | 77,550  | 41,366     |
| Bolsover                 | 320                               | 20,920                                 | 32,876  | 11,956     | 41,839                                 | 65,752  | 23,912     | 31,379                                    | 49,314  | 17,934     |
| Boston                   | 180                               | 18,725                                 | 40,941  | 22,216     | 37,450                                 | 81,882  | 44,432     | 28,088                                    | 61,411  | 33,324     |
| Broxtowe                 | 278                               | 20,940                                 | 37,339  | 16,398     | 41,881                                 | 74,678  | 32,797     | 31,411                                    | 56,008  | 24,598     |
| Charnwood                | 171                               | 22,838                                 | 45,506  | 22,668     | 45,677                                 | 91,012  | 45,335     | 34,258                                    | 68,259  | 34,002     |
| Chesterfield             | 282                               | 20,743                                 | 36,915  | 16,172     | 41,486                                 | 73,830  | 32,345     | 31,114                                    | 55,373  | 24,258     |
| Corby                    | 90                                | 22,792                                 | 50,481  | 27,690     | 45,583                                 | 100,962                                       | 55,379     | 34,187                                    | 75,722  | 41,534     |
| Daventry                 | 111                               | 23,530                                 | 48,997  | 25,467     | 47,060                                 | 97,994  | 50,934     | 35,295                                    | 73,495  | 38,200     |
| Derby UA                 | 216                               | 30,072                                 | 50,572  | 20,500     | 60,143                                 | 101,144                                       | 41,001     | 45,107                                    | 75,858  | 30,751     |
| Derbyshire Dales         | 234                               | 19,973                                 | 39,609  | 19,636     | 39,946                                 | 79,219  | 39,272     | 29,960                                    | 59,414  | 29,454     |
| East Lindsey             | 183                               | 18,205                                 | 40,272  | 22,067     | 36,410                                 | 80,545  | 44,134     | 27,308                                    | 60,408  | 33,101     |
| E. Northamptonshire      | 86                                | 18,762                                 | 47,145  | 28,384     | 37,523                                 | 94,291  | 56,767     | 28,142                                    | 70,718  | 42,576     |
| Erewash                  | 191                               | 20,545                                 | 42,324  | 21,779     | 41,090                                 | 84,648  | 43,558     | 30,818                                    | 63,486  | 32,668     |
| Gedling                  | 300                               | 22,188                                 | 37,120  | 14,932     | 44,377                                 | 74,241  | 29,864     | 33,283                                    | 55,681  | 22,398     |
| Harborough               | 119                               | 20,712                                 | 45,870  | 25,159     | 41,423                                 | 91,741  | 50,318     | 31,067                                    | 68,806  | 37,738     |
| High Peak                | 319                               | 21,616                                 | 33,915  | 12,299     | 43,233                                 | 67,831  | 24,598     | 32,425                                    | 50,873  | 18,448     |
| Hinckley and<br>Bosworth | 287                               | 23,873                                 | 39,578  | 15,705     | 47,746                                 | 79,155  | 31,409     | 35,810                                    | 59,367  | 23,557     |
| Kettering                | 114                               | 22,589                                 | 47,904  | 25,315     | 45,178                                 | 95,807  | 50,630     | 33,883                                    | 71,855  | 37,972     |



| East Midlands c              | ont.                              | Single                                 | household                                     |            | Couples w                              | ithout child                                  | ren        | Couples                                   | s with childr                                 | en         |
|------------------------------|-----------------------------------|--|---|------------|--|---|------------|---|---|------------|
| Local Authority              | Rank<br>of gap<br>(out of<br>325) | Actual<br>earnings /<br>year (£, 2012) | Housing-<br>inflated<br>earnings<br>(£, 2012) | Gap<br>(£) | Actual<br>earnings /<br>year (£, 2012) | Housing-<br>inflated<br>earnings<br>(£, 2012) | Gap<br>(£) | Actual<br>earnings /<br>year (£,<br>2012) | Housing-<br>inflated<br>earnings<br>(£, 2012) | Gap<br>(£) |
| Leicester UA                 | 185                               | 23,150                                 | 45,150  | 22,000     | 46,301                                 | 90,301  | 44,000     | 34,726                                    | 67,725  | 33,000     |
| Lincoln                      | 249                               | 22,194                                 | 40,624  | 18,431     | 44,387                                 | 81,248  | 36,861     | 33,290                                    | 60,936  | 27,646     |
| Mansfield                    | 286                               | 18,959                                 | 34,706  | 15,747     | 37,918                                 | 69,413  | 31,494     | 28,439                                    | 52,059  | 23,621     |
| Melton                       | 230                               | 19,760                                 | 39,645  | 19,885     | 39,520                                 | 79,289  | 39,769     | 29,640                                    | 59,467  | 29,827     |
| Newark and<br>Sherwood       | 264                               | 20,337                                 | 37,807  | 17,470     | 40,674                                 | 75,614  | 34,940     | 30,506                                    | 56,711  | 26,205     |
| North East<br>Derbyshire     | 258                               | 18,720                                 | 36,453  | 17,733     | 37,440                                 | 72,905  | 35,465     | 28,080                                    | 54,679  | 26,599     |
| North Kesteven               | 321                               | 23,031                                 | 34,789  | 11,758     | 46,062                                 | 69,578  | 23,516     | 34,546                                    | 52,183  | 17,637     |
| North West<br>Leicestershire | 209                               | 25,719                                 | 46,557  | 20,838     | 51,438                                 | 93,115  | 41,677     | 38,579                                    | 69,836  | 31,257     |
| Northampton                  | 143                               | 24,773                                 | 48,691  | 23,919     | 49,546                                 | 97,383  | 47,837     | 37,159                                    | 73,037  | 35,878     |
| Nottingham UA                | 315                               | 24,466                                 | 38,126  | 13,660     | 48,932                                 | 76,253  | 27,321     | 36,699                                    | 57,190  | 20,491     |
| Oadby and Wigston            | 304                               | 19,703                                 | 34,287  | 14,584     | 39,406                                 | 68,573  | 29,168     | 29,554                                    | 51,430  | 21,876     |
| Rushcliffe                   | 237                               | 23,171                                 | 42,599  | 19,428     | 46,342                                 | 85,198  | 38,855     | 34,757                                    | 63,898  | 29,142     |
| Rutland UA                   | 201                               | 20,296                                 | 41,420  | 21,125     | 40,591                                 | 82,841  | 42,250     | 30,443                                    | 62,131  | 31,687     |
| South Derbyshire             | 130                               | 23,624                                 | 48,207  | 24,583     | 47,247                                 | 96,414  | 49,166     | 35,435                                    | 72,310  | 36,875     |
| South Holland                | 165                               | 20,597                                 | 43,609  | 23,012     | 41,194                                 | 87,217  | 46,023     | 30,896                                    | 65,413  | 34,517     |
| South Kesteven               | 253                               | 20,249                                 | 38,340  | 18,091     | 40,498                                 | 76,680  | 36,182     | 30,373                                    | 57,510  | 27,137     |
| South<br>Northamptonshire    | 242                               | 23,197                                 | 42,190  | 18,993     | 46,394                                 | 84,381  | 37,987     | 34,796                                    | 63,286  | 28,490     |
| Wellingborough               | 94                                | 22,058                                 | 49,177  | 27,119     | 44,117                                 | 98,354  | 54,237     | 33,088                                    | 73,765  | 40,678     |
| West Lindsey                 | 277                               | 19,432                                 | 35,932  | 16,499     | 38,865                                 | 71,863  | 32,998     | 29,149                                    | 53,897  | 24,749     |



| East of Engla              | nd                                | Sing                                      | le household                                  |            | Couples w                              | vithout child                                 | ren        | Couple                                    | s with childr                                 | en         |
|----------------------------|-----------------------------------|---|---|------------|--|---|------------|---|---|------------|
| Local Authority            | Rank<br>of gap<br>(out of<br>325) | Actual<br>earnings /<br>year (£,<br>2012) | Housing-<br>inflated<br>earnings<br>(£, 2012) | Gap<br>(£) | Actual<br>earnings /<br>year (£, 2012) | Housing-<br>inflated<br>earnings<br>(£, 2012) | Gap<br>(£) | Actual<br>earnings /<br>year (£,<br>2012) | Housing-<br>inflated<br>earnings<br>(£, 2012) | Gap<br>(£) |
| Babergh                    | 113                               | 17,358                                    | 42,676  | 25,318     | 34,715                                 | 85,351  | 50,636     | 26,036                                    | 64,013  | 37,977     |
| Basildon                   | 52                                | 24,638                                    | 57,624  | 32,987     | 49,275                                 | 115,249                                       | 65,974     | 36,956                                    | 86,437  | 49,480     |
| Bedford UA                 | 145                               | 23,093                                    | 46,927  | 23,834     | 46,186                                 | 93,854  | 47,668     | 34,640                                    | 70,391  | 35,751     |
| Braintree                  | 170                               | 22,578                                    | 45,322  | 22,743     | 45,157                                 | 90,643  | 45,486     | 33,868                                    | 67,982  | 34,115     |
| Breckland                  | 177                               | 19,583                                    | 41,961  | 22,378     | 39,166                                 | 83,922  | 44,756     | 29,375                                    | 62,942  | 33,567     |
| Brentwood                  | 194                               | 28,418                                    | 50,099  | 21,681     | 56,836                                 | 100,198                                       | 43,362     | 42,627                                    | 75,148  | 32,521     |
| Broadland                  | 204                               | 24,071                                    | 45,110  | 21,039     | 48,142                                 | 90,220  | 42,078     | 36,106                                    | 67,665  | 31,559     |
| Broxbourne                 | 72                                | 22,953                                    | 53,509  | 30,556     | 45,906                                 | 107,018                                       | 61,112     | 34,429                                    | 80,263  | 45,834     |
| Cambridge                  | 28                                | 27,966                                    | 68,980  | 41,014     | 55,931                                 | 137,960                                       | 82,029     | 41,948                                    | 103,470                                       | 61,521     |
| Castle Point               | 184                               | 18,434                                    | 40,443  | 22,009     | 36,868                                 | 80,886  | 44,018     | 27,651                                    | 60,665  | 33,014     |
| Central<br>Bedfordshire UA | 67                                | 23,280                                    | 54,252  | 30,972     | 46,561                                 | 108,505                                       | 61,944     | 34,921                                    | 81,379  | 46,458     |
| Chelmsford                 | 80                                | 23,499                                    | 52,838  | 29,339     | 46,998                                 | 105,676                                       | 58,678     | 35,248                                    | 79,257  | 44,009     |
| Colchester                 | 138                               | 22,714                                    | 47,039  | 24,325     | 45,427                                 | 94,078  | 48,650     | 34,070                                    | 70,558  | 36,488     |
| Dacorum                    | 48                                | 25,735                                    | 59,891  | 34,156     | 51,470                                 | 119,782                                       | 68,313     | 38,602                                    | 89,837  | 51,234     |
| East<br>Cambridgeshire     | 160                               | 23,338                                    | 46,522  | 23,184     | 46,675                                 | 93,043  | 46,368     | 35,006                                    | 69,782  | 34,776     |
| East Hertfordshire         | 85                                | 22,864                                    | 51,666  | 28,801     | 45,729                                 | 103,331                                       | 57,603     | 34,297                                    | 77,499  | 43,202     |
| Epping Forest              | 190                               | 24,794                                    | 46,616  | 21,823     | 49,587                                 | 93,233  | 43,646     | 37,190                                    | 69,925  | 32,734     |
| Fenland                    | 123                               | 20,946                                    | 45,869  | 24,923     | 41,891                                 | 91,737  | 49,846     | 31,418                                    | 68,803  | 37,384     |
| Forest Heath               | 283                               | 20,628                                    | 36,753  | 16,125     | 41,257                                 | 73,507  | 32,250     | 30,943                                    | 55,130  | 24,188     |
| Great Yarmouth             | 101                               | 22,079                                    | 48,599  | 26,520     | 44,158                                 | 97,199  | 53,040     | 33,119                                    | 72,899  | 39,780     |
| Harlow                     | 189                               | 25,490                                    | 47,349  | 21,858     | 50,981                                 | 94,697  | 43,716     | 38,236                                    | 71,023  | 32,787     |
| Hertsmere                  | 45                                | 28,080                                    | 62,791  | 34,711     | 56,160                                 | 125,581                                       | 69,421     | 42,120                                    | 94,186  | 52,066     |



| East of England                 | cont.                             | Singl                                     | e household                                   |            | Couples w                              | vithout child                                 | ren        | Couples                                   | s with childr                                 | en         |
|---------------------------------|-----------------------------------|---|---|------------|--|---|------------|---|---|------------|
| Local Authority                 | Rank<br>of gap<br>(out of<br>325) | Actual<br>earnings /<br>year (£,<br>2012) | Housing-<br>inflated<br>earnings<br>(£, 2012) | Gap<br>(£) | Actual<br>earnings /<br>year (£, 2012) | Housing-<br>inflated<br>earnings<br>(£, 2012) | Gap<br>(£) | Actual<br>earnings /<br>year (£,<br>2012) | Housing-<br>inflated<br>earnings<br>(£, 2012) | Gap<br>(£) |
| Huntingdonshire                 | 148                               | 24,591                                    | 48,227  | 23,637     | 49,182                                 | 96,455  | 47,273     | 36,886                                    | 72,341  | 35,455     |
| Ipswich                         | 243                               | 23,499                                    | 42,167  | 18,668     | 46,998                                 | 84,334  | 37,337     | 35,248                                    | 63,251  | 28,002     |
| King's Lynn and<br>West Norfolk | 109                               | 21,268                                    | 46,826  | 25,558     | 42,536                                 | 93,652  | 51,116     | 31,902                                    | 70,239  | 38,337     |
| Luton UA                        | 34                                | 22,870                                    | 60,746  | 37,877     | 45,739                                 | 121,492                                       | 75,753     | 34,304                                    | 91,119  | 56,815     |
| Maldon                          | 307                               | 24,658                                    | 39,044  | 14,385     | 49,317                                 | 78,088  | 28,771     | 36,988                                    | 58,566  | 21,578     |
| Mid Suffolk                     | 187                               | 19,427                                    | 41,351  | 21,924     | 38,854                                 | 82,702  | 43,847     | 29,141                                    | 62,026  | 32,885     |
| North Hertfordshire             | 157                               | 23,457                                    | 46,822  | 23,365     | 46,914                                 | 93,644  | 46,730     | 35,186                                    | 70,233  | 35,047     |
| North Norfolk                   | 212                               | 20,618                                    | 41,341  | 20,723     | 41,236                                 | 82,682  | 41,446     | 30,927                                    | 62,011  | 31,084     |
| Norwich                         | 49                                | 20,410                                    | 54,222  | 33,812     | 40,820                                 | 108,444                                       | 67,624     | 30,615                                    | 81,333  | 50,718     |
| Peterborough UA                 | 127                               | 23,530                                    | 48,255  | 24,725     | 47,060                                 | 96,509  | 49,449     | 35,295                                    | 72,382  | 37,087     |
| Rochford                        | 108                               | 18,741                                    | 44,343  | 25,602     | 37,482                                 | 88,686  | 51,204     | 28,111                                    | 66,514  | 38,403     |
| S. Cambridgeshire               | 117                               | 31,975                                    | 57,150  | 25,175     | 63,950                                 | 114,300                                       | 50,351     | 47,962                                    | 85,725  | 37,763     |
| South Norfolk                   | 235                               | 25,709                                    | 45,280  | 19,571     | 51,418                                 | 90,560  | 39,142     | 38,563                                    | 67,920  | 29,357     |
| Southend-on-Sea<br>UA           | 40                                | 21,112                                    | 56,865  | 35,753     | 42,224                                 | 113,731                                       | 71,507     | 31,668                                    | 85,298  | 53,630     |
| St Albans                       | 29                                | 24,029                                    | 64,767  | 40,737     | 48,058                                 | 129,533                                       | 81,475     | 36,044                                    | 97,150  | 61,106     |
| St Edmundsbury                  | 168                               | 21,206                                    | 44,126  | 22,921     | 42,411                                 | 88,253  | 45,842     | 31,808                                    | 66,190  | 34,381     |
| Stevenage                       | 132                               | 28,106                                    | 52,601  | 24,495     | 56,212                                 | 105,202                                       | 48,990     | 42,159                                    | 78,902  | 36,743     |
| Suffolk Coastal                 | 58                                | 25,256                                    | 57,116  | 31,860     | 50,513                                 | 114,233                                       | 63,720     | 37,885                                    | 85,674  | 47,790     |
| Tendring                        | 134                               | 18,985                                    | 43,434  | 24,449     | 37,970                                 | 86,868  | 48,898     | 28,478                                    | 65,151  | 36,673     |
| Three Rivers                    | 39                                | 28,460                                    | 65,257  | 36,797     | 56,919                                 | 130,514                                       | 73,594     | 42,689                                    | 97,885  | 55,196     |
| Thurrock UA                     | 69                                | 20,961                                    | 51,726  | 30,765     | 41,922                                 | 103,452                                       | 61,529     | 31,442                                    | 77,589  | 46,147     |
| Uttlesford                      | 118                               | 26,796                                    | 51,968  | 25,172     | 53,591                                 | 103,936                                       | 50,345     | 40,193                                    | 77,952  | 37,758     |



| East of England | cont.                             | Singl                                     | le household                                  |            | Couples w                              | ren   | Couples with children |   | en  |            |
|-----------------|-----------------------------------|---|---|------------|--|---|-----------------------|---|---|------------|
| Local Authority | Rank<br>of gap<br>(out of<br>325) | Actual<br>earnings /<br>year (£,<br>2012) | Housing-<br>inflated<br>earnings<br>(£, 2012) | Gap<br>(£) | Actual<br>earnings /<br>year (£, 2012) | Housing-<br>inflated<br>earnings<br>(£, 2012) | Gap<br>(£)            | Actual<br>earnings /<br>year (£,<br>2012) | Housing-<br>inflated<br>earnings<br>(£, 2012) | Gap<br>(£) |
| Watford         | 19                                | 22,147                                    | 69,585  | 47,438     | 44,294                                 | 139,170                                       | 94,876                | 33,220                                    | 104,378                                       | 71,157     |
| Waveney         | 182                               | 18,855                                    | 40,929  | 22,074     | 37,710                                 | 81,858  | 44,148                | 28,283                                    | 61,393  | 33,111     |
| Welwyn Hatfield | 97                                | 27,992                                    | 54,758  | 26,766     | 55,983                                 | 109,516                                       | 53,533                | 41,987                                    | 82,137  | 40,150     |



| London                    |                                   | Sing                                      | le househol                                   | d       | Couples                                   | without chil                                  | dren    | Couple                                    | es with child                                 | dren    |
|---------------------------|-----------------------------------|---|---|---------|---|---|---------|---|---|---------|
| Local Authority           | Rank<br>of gap<br>(out of<br>325) | Actual<br>earnings /<br>year (£,<br>2012) | Housing-<br>inflated<br>earnings<br>(£, 2012) | Gap (£) | Actual<br>earnings /<br>year (£,<br>2012) | Housing-<br>inflated<br>earnings<br>(£, 2012) | Gap (£) | Actual<br>earnings /<br>year (£,<br>2012) | Housing-<br>inflated<br>earnings<br>(£, 2012) | Gap (£) |
| Barking&Dagenham          | 115                               | 31,564                                    | 56,806  | 25,242  | 63,128                                    | 113,612                                       | 50,484  | 47,346                                    | 85,209  | 37,863  |
| Barnet                    | 32                                | 25,589                                    | 63,790  | 38,201  | 51,178                                    | 127,581                                       | 76,402  | 38,384                                    | 95,686  | 57,302  |
| Bexley                    | 88                                | 24,627                                    | 52,544  | 27,917  | 49,254                                    | 105,088                                       | 55,833  | 36,941                                    | 78,816  | 41,875  |
| Brent                     | 9                                 | 25,012                                    | 87,060  | 62,048  | 50,024                                    | 174,120                                       | 124,096 | 37,518                                    | 130,590                                       | 93,072  |
| Bromley                   | 196                               | 26,057                                    | 47,680  | 21,623  | 52,114                                    | 95,360  | 43,246  | 39,086                                    | 71,520  | 32,434  |
| Camden                    | 6                                 | 38,620                                    | 111,467                                       | 72,847  | 77,241                                    | 222,934                                       | 145,694 | 57,931                                    | 167,201                                       | 109,270 |
| City of London            | 3                                 | 58,562                                    | 155,868                                       | 97,306  | 117,125                                   | 311,737                                       | 194,612 | 87,844                                    | 233,803                                       | 145,959 |
| Croydon                   | 57                                | 27,862                                    | 59,736  | 31,875  | 55,723                                    | 119,473                                       | 63,749  | 41,792                                    | 89,604  | 47,812  |
| Ealing                    | 14                                | 27,732                                    | 80,917  | 53,185  | 55,463                                    | 161,834                                       | 106,370 | 41,597                                    | 121,375                                       | 79,778  |
| Enfield                   | 51                                | 26,421                                    | 59,559  | 33,138  | 52,842                                    | 119,118                                       | 66,276  | 39,632                                    | 89,339  | 49,707  |
| Greenwich                 | 35                                | 26,640                                    | 64,505  | 37,865  | 53,279                                    | 129,009                                       | 75,730  | 39,959                                    | 96,757  | 56,797  |
| Hackney                   | 2                                 | 31,304                                    | 131,924                                       | 100,620 | 62,608                                    | 263,847                                       | 201,239 | 46,956                                    | 197,885                                       | 150,929 |
| Hammersmith and<br>Fulham | 4                                 | 33,842                                    | 120,779                                       | 86,938  | 67,683                                    | 241,559                                       | 173,876 | 50,762                                    | 181,169                                       | 130,407 |
| Haringey                  | 15                                | 26,525                                    | 78,833  | 52,308  | 53,050                                    | 157,666                                       | 104,616 | 39,788                                    | 118,250                                       | 78,462  |
| Harrow                    | 30                                | 24,648                                    | 65,326  | 40,678  | 49,296                                    | 130,652                                       | 81,356  | 36,972                                    | 97,989  | 61,017  |
| Havering                  | 297                               | 24,544                                    | 39,846  | 15,302  | 49,088                                    | 79,692  | 30,604  | 36,816                                    | 59,769  | 22,953  |
| Hillingdon                | 23                                | 33,379                                    | 76,445  | 43,066  | 66,758                                    | 152,889                                       | 86,131  | 50,068                                    | 114,667                                       | 64,599  |
| Hounslow                  | 16                                | 32,744                                    | 84,076  | 51,331  | 65,489                                    | 168,152                                       | 102,663 | 49,117                                    | 126,114                                       | 76,997  |
| Islington                 | 11                                | 41,096                                    | 101,021                                       | 59,925  | 82,191                                    | 202,042                                       | 119,850 | 61,643                                    | 151,531                                       | 89,888  |
| Kensington and<br>Chelsea | 5                                 | 31,970                                    | 104,829                                       | 72,859  | 63,939                                    | 209,658                                       | 145,719 | 47,954                                    | 157,243                                       | 109,289 |
| Kingston upon<br>Thames   | 21                                | 27,186                                    | 72,434  | 45,249  | 54,371                                    | 144,869                                       | 90,498  | 40,778                                    | 108,652                                       | 67,873  |



| London con              | t.                                | Sing                                      | le household                                  | d       | Couples                                   | without chil                                  | dren    | Couple                                    | es with child                                 | dren    |
|-------------------------|-----------------------------------|---|---|---------|---|---|---------|---|---|---------|
| Local Authority         | Rank<br>of gap<br>(out of<br>325) | Actual<br>earnings /<br>year (£,<br>2012) | Housing-<br>inflated<br>earnings<br>(£, 2012) | Gap (£) | Actual<br>earnings /<br>year (£,<br>2012) | Housing-<br>inflated<br>earnings<br>(£, 2012) | Gap (£) | Actual<br>earnings /<br>year (£,<br>2012) | Housing-<br>inflated<br>earnings<br>(£, 2012) | Gap (£) |
| Lambeth                 | 8                                 | 36,130                                    | 99,210  | 63,080  | 72,259                                    | 198,420                                       | 126,161 | 54,194                                    | 148,815                                       | 94,621  |
| Lewisham                | 13                                | 24,341                                    | 78,050  | 53,709  | 48,682                                    | 156,101                                       | 107,418 | 36,512                                    | 117,075                                       | 80,564  |
| Merton                  | 24                                | 26,551                                    | 69,404  | 42,853  | 53,102                                    | 138,808                                       | 85,705  | 39,827                                    | 104,106                                       | 64,279  |
| Newham                  | 12                                | 26,426                                    | 81,779  | 55,353  | 52,853                                    | 163,558                                       | 110,705 | 39,640                                    | 122,668                                       | 83,029  |
| Redbridge               | 33                                | 23,816                                    | 61,936  | 38,120  | 47,632                                    | 123,873                                       | 76,241  | 35,724                                    | 92,905  | 57,181  |
| Richmond upon<br>Thames | 25                                | 29,411                                    | 71,794  | 42,383  | 58,822                                    | 143,588                                       | 84,766  | 44,117                                    | 107,691                                       | 63,574  |
| Southwark               | 7                                 | 37,939                                    | 102,736                                       | 64,797  | 75,878                                    | 205,472                                       | 129,593 | 56,909                                    | 154,104                                       | 97,195  |
| Sutton                  | 38                                | 25,272                                    | 62,338  | 37,066  | 50,544                                    | 124,677                                       | 74,133  | 37,908                                    | 93,508  | 55,600  |
| Tower Hamlets           | 18                                | 50,164                                    | 100,075                                       | 49,910  | 100,329                                   | 200,150                                       | 99,821  | 75,247                                    | 150,112                                       | 74,866  |
| Waltham Forest          | 31                                | 24,430                                    | 64,992  | 40,562  | 48,859                                    | 129,983                                       | 81,124  | 36,644                                    | 97,487  | 60,843  |
| Wandsworth              | 10                                | 27,316                                    | 88,095  | 60,779  | 54,631                                    | 176,189                                       | 121,558 | 40,973                                    | 132,142                                       | 91,168  |
| Westminster             | 1                                 | 41,194                                    | 146,569                                       | 105,375 | 82,389                                    | 293,138                                       | 210,749 | 61,792                                    | 219,854                                       | 158,062 |



| North East                 |                                   | Single                                 | household                                     |            | Couples w                              | ithout child                                  | ren        | Couples                                   | s with childr                                 | en         |
|----------------------------|-----------------------------------|--|---|------------|--|---|------------|---|---|------------|
| Local Authority            | Rank<br>of gap<br>(out of<br>325) | Actual<br>earnings /<br>year (£, 2012) | Housing<br>-inflated<br>earnings<br>(£, 2012) | Gap<br>(£) | Actual<br>earnings /<br>year (£, 2012) | Housing-<br>inflated<br>earnings<br>(£, 2012) | Gap<br>(£) | Actual<br>earnings /<br>year (£,<br>2012) | Housing-<br>inflated<br>earnings<br>(£, 2012) | Gap<br>(£) |
| Darlington UA              | 294                               | 21,388                                 | 36,916  | 15,528     | 42,775                                 | 73,831  | 31,056     | 32,081                                    | 55,373  | 23,292     |
| Durham UA                  | 306                               | 22,422                                 | 36,879  | 14,456     | 44,845                                 | 73,757  | 28,912     | 33,634                                    | 55,318  | 21,684     |
| Gateshead                  | 312                               | 24,445                                 | 38,343  | 13,897     | 48,890                                 | 76,685  | 27,795     | 36,668                                    | 57,514  | 20,846     |
| Hartlepool UA              | 159                               | 21,627                                 | 44,946  | 23,319     | 43,254                                 | 89,892  | 46,639     | 32,440                                    | 67,419  | 34,979     |
| Middlesbrough UA           | 291                               | 22,537                                 | 38,144  | 15,607     | 45,074                                 | 76,288  | 31,214     | 33,805                                    | 57,216  | 23,411     |
| Newcastle upon<br>Tyne     | 163                               | 23,780                                 | 46,917  | 23,137     | 47,559                                 | 93,834  | 46,274     | 35,669                                    | 70,375  | 34,706     |
| North Tyneside             | 259                               | 23,832                                 | 41,546  | 17,714     | 47,663                                 | 83,091  | 35,428     | 35,747                                    | 62,318  | 26,571     |
| Northumberland<br>UA       | 313                               | 20,540                                 | 34,332  | 13,792     | 41,080                                 | 68,664  | 27,584     | 30,810                                    | 51,498  | 20,688     |
| Redcar and<br>Cleveland UA | 139                               | 19,568                                 | 43,849  | 24,281     | 39,135                                 | 87,698  | 48,563     | 29,351                                    | 65,774  | 36,422     |
| South Tyneside             | 318                               | 20,904                                 | 34,019  | 13,115     | 41,808                                 | 68,038  | 26,230     | 31,356                                    | 51,028  | 19,672     |
| Stockton-on-Tees<br>UA     | 266                               | 22,703                                 | 39,972  | 17,269     | 45,406                                 | 79,944  | 34,538     | 34,055                                    | 59,958  | 25,904     |
| Sunderland                 | 322                               | 22,833                                 | 34,470  | 11,637     | 45,666                                 | 68,941  | 23,274     | 34,250                                    | 51,705  | 17,456     |



| North West                      |                                   | Single                                 | household                                     |            | Couples w                              | ithout child                                  | lren       | Couples                                   | s with childr                                 | en         |
|---------------------------------|-----------------------------------|--|---|------------|--|---|------------|---|---|------------|
| Local Authority                 | Rank<br>of gap<br>(out of<br>325) | Actual<br>earnings /<br>year (£, 2012) | Housing-<br>inflated<br>earnings<br>(£, 2012) | Gap<br>(£) | Actual<br>earnings /<br>year (£, 2012) | Housing-<br>inflated<br>earnings<br>(£, 2012) | Gap<br>(£) | Actual<br>earnings /<br>year (£,<br>2012) | Housing-<br>inflated<br>earnings<br>(£, 2012) | Gap<br>(£) |
| Allerdale                       | 211                               | 17,087                                 | 37,859  | 20,772     | 34,174                                 | 75,718  | 41,544     | 25,631                                    | 56,788  | 31,158     |
| Barrow-in-Furness               | 275                               | 23,764                                 | 40,494  | 16,730     | 47,528                                 | 80,988  | 33,460     | 35,646                                    | 60,741  | 25,095     |
| Blackburn with<br>Darwen UA     | 263                               | 23,218                                 | 40,728  | 17,510     | 46,436                                 | 81,457  | 35,021     | 34,827                                    | 61,093  | 26,266     |
| Blackpool UA                    | 324                               | 19,375                                 | 29,497  | 10,122     | 38,750                                 | 58,995  | 20,244     | 29,063                                    | 44,246  | 15,183     |
| Bolton                          | 285                               | 20,748                                 | 36,566  | 15,818     | 41,496                                 | 73,132  | 31,636     | 31,122                                    | 54,849  | 23,727     |
| Burnley                         | 325                               | 23,873                                 | 33,884  | 10,011     | 47,746                                 | 67,767  | 20,021     | 35,810                                    | 50,826  | 15,016     |
| Bury                            | 238                               | 21,772                                 | 41,117  | 19,344     | 43,545                                 | 82,234  | 38,689     | 32,659                                    | 61,675  | 29,017     |
| Carlisle                        | 271                               | 20,691                                 | 37,706  | 17,016     | 41,382                                 | 75,413  | 34,031     | 31,036                                    | 56,560  | 25,523     |
| Cheshire East UA                | 181                               | 23,998                                 | 46,116  | 22,118     | 47,996                                 | 92,232  | 44,236     | 35,997                                    | 69,174  | 33,177     |
| Cheshire West and<br>Chester UA | 203                               | 22,152                                 | 43,203  | 21,051     | 44,304                                 | 86,407  | 42,103     | 33,228                                    | 64,805  | 31,577     |
| Chorley                         | 273                               | 21,263                                 | 38,237  | 16,975     | 42,526                                 | 76,475  | 33,949     | 31,894                                    | 57,356  | 25,462     |
| Copeland                        | 251                               | 33,212                                 | 51,402  | 18,190     | 66,425                                 | 102,805                                       | 36,380     | 49,819                                    | 77,103  | 27,285     |
| Eden                            | 279                               | 19,932                                 | 36,269  | 16,338     | 39,863                                 | 72,539  | 32,676     | 29,897                                    | 54,404  | 24,507     |
| Fylde                           | 174                               | 25,334                                 | 47,833  | 22,499     | 50,669                                 | 95,667  | 44,998     | 38,002                                    | 71,750  | 33,749     |
| Halton UA                       | 289                               | 24,783                                 | 40,437  | 15,654     | 49,566                                 | 80,874  | 31,307     | 37,175                                    | 60,655  | 23,481     |
| Hyndburn                        | 219                               | 22,630                                 | 43,036  | 20,406     | 45,261                                 | 86,073  | 40,812     | 33,946                                    | 64,555  | 30,609     |
| Knowsley                        | 317                               | 25,724                                 | 39,085  | 13,361     | 51,449                                 | 78,171  | 26,722     | 38,587                                    | 58,628  | 20,041     |
| Lancaster                       | 232                               | 23,774                                 | 43,531  | 19,757     | 47,549                                 | 87,063  | 39,514     | 35,662                                    | 65,297  | 29,635     |
| Liverpool                       | 225                               | 24,404                                 | 44,489  | 20,085     | 48,807                                 | 88,978  | 40,171     | 36,605                                    | 66,733  | 30,128     |
| Manchester                      | 50                                | 26,754                                 | 60,518  | 33,764     | 53,508                                 | 121,036                                       | 67,528     | 40,131                                    | 90,777  | 50,646     |
| Oldham                          | 274                               | 20,327                                 | 37,140  | 16,813     | 40,654                                 | 74,280  | 33,627     | 30,490                                    | 55,710  | 25,220     |
| Pendle                          | 220                               | 21,003                                 | 41,339  | 20,336     | 42,006                                 | 82,678  | 40,672     | 31,504                                    | 62,008  | 30,504     |



| North West co   | ont.                              | Single                                 | household                                     |            | Couples w                              | vithout child                                 | ren        | Couples                                   | s with childr                                 | en         |
|-----------------|-----------------------------------|--|---|------------|--|---|------------|---|---|------------|
| Local Authority | Rank<br>of gap<br>(out of<br>325) | Actual<br>earnings /<br>year (£, 2012) | Housing-<br>inflated<br>earnings<br>(£, 2012) | Gap<br>(£) | Actual<br>earnings /<br>year (£, 2012) | Housing-<br>inflated<br>earnings<br>(£, 2012) | Gap<br>(£) | Actual<br>earnings /<br>year (£,<br>2012) | Housing-<br>inflated<br>earnings<br>(£, 2012) | Gap<br>(£) |
| Preston         | 281                               | 22,963                                 | 39,245  | 16,282     | 45,926                                 | 78,491  | 32,564     | 34,445                                    | 58,868  | 24,423     |
| Ribble Valley   | 112                               | 21,216                                 | 46,649  | 25,433     | 42,432                                 | 93,297  | 50,865     | 31,824                                    | 69,973  | 38,149     |
| Rochdale        | 241                               | 22,339                                 | 41,395  | 19,056     | 44,678                                 | 82,790  | 38,112     | 33,509                                    | 62,093  | 28,584     |
| Rossendale      | 314                               | 18,580                                 | 32,362  | 13,783     | 37,159                                 | 64,724  | 27,565     | 27,869                                    | 48,543  | 20,674     |
| Salford         | 250                               | 25,464                                 | 43,855  | 18,391     | 50,929                                 | 87,710  | 36,782     | 38,197                                    | 65,783  | 27,586     |
| Sefton          | 301                               | 19,926                                 | 34,858  | 14,932     | 39,853                                 | 69,717  | 29,864     | 29,890                                    | 52,288  | 22,398     |
| South Lakeland  | 162                               | 20,301                                 | 43,466  | 23,165     | 40,602                                 | 86,932  | 46,330     | 30,451                                    | 65,199  | 34,748     |
| South Ribble    | 223                               | 21,835                                 | 42,052  | 20,218     | 43,670                                 | 84,105  | 40,435     | 32,752                                    | 63,079  | 30,326     |
| St Helens       | 323                               | 22,162                                 | 32,493  | 10,330     | 44,325                                 | 64,985  | 20,660     | 33,244                                    | 48,739  | 15,495     |
| Stockport       | 213                               | 23,187                                 | 43,851  | 20,664     | 46,374                                 | 87,701  | 41,327     | 34,780                                    | 65,776  | 30,996     |
| Tameside        | 310                               | 23,936                                 | 38,029  | 14,093     | 47,871                                 | 76,058  | 28,186     | 35,903                                    | 57,043  | 21,140     |
| Trafford        | 78                                | 25,007                                 | 54,690  | 29,683     | 50,014                                 | 109,380                                       | 59,366     | 37,510                                    | 82,035  | 44,525     |
| Warrington UA   | 166                               | 23,982                                 | 46,975  | 22,992     | 47,965                                 | 93,950  | 45,985     | 35,974                                    | 70,462  | 34,489     |
| West Lancashire | 239                               | 22,168                                 | 41,264  | 19,096     | 44,335                                 | 82,527  | 38,192     | 33,251                                    | 61,896  | 28,644     |
| Wigan           | 270                               | 21,408                                 | 38,501  | 17,093     | 42,817                                 | 77,003  | 34,186     | 32,113                                    | 57,752  | 25,639     |
| Wirral          | 131                               | 19,448                                 | 43,953  | 24,505     | 38,896                                 | 87,906  | 49,010     | 29,172                                    | 65,929  | 36,757     |
| Wyre            | 298                               | 20,732                                 | 35,892  | 15,160     | 41,465                                 | 71,785  | 30,320     | 31,099                                    | 53,839  | 22,740     |



| South East               |                                   | Single                                 | ingle household                               |            | Couples                                | without chil                                  | dren    | Couple                                    | s with child                                  | lren       |
|--------------------------|-----------------------------------|--|---|------------|--|---|---------|---|---|------------|
| Local Authority          | Rank<br>of gap<br>(out of<br>325) | Actual<br>earnings /<br>year (£, 2012) | Housing-<br>inflated<br>earnings<br>(£, 2012) | Gap<br>(£) | Actual<br>earnings /<br>year (£, 2012) | Housing-<br>inflated<br>earnings<br>(£, 2012) | Gap (£) | Actual<br>earnings /<br>year (£,<br>2012) | Housing-<br>inflated<br>earnings<br>(£, 2012) | Gap<br>(£) |
| Adur                     | 53                                | 21,564                                 | 54,389  | 32,825     | 43,129                                 | 108,779                                       | 65,650  | 32,347                                    | 81,584  | 49,237     |
| Arun                     | 66                                | 18,730                                 | 49,812  | 31,081     | 37,461                                 | 99,623  | 62,162  | 28,096                                    | 74,717  | 46,622     |
| Ashford                  | 124                               | 23,343                                 | 48,216  | 24,873     | 46,686                                 | 96,432  | 49,746  | 35,014                                    | 72,324  | 37,310     |
| Aylesbury Vale           | 233                               | 26,317                                 | 46,015  | 19,698     | 52,634                                 | 92,030  | 39,395  | 39,476                                    | 69,022  | 29,547     |
| Basingstoke and<br>Deane | 153                               | 30,274                                 | 53,787  | 23,513     | 60,549                                 | 107,574                                       | 47,025  | 45,412                                    | 80,680  | 35,269     |
| Bracknell Forest<br>UA   | 41                                | 34,294                                 | 69,618  | 35,324     | 68,588                                 | 139,235                                       | 70,647  | 51,441                                    | 104,426                                       | 52,985     |
| Brighton&Hove UA         | 20                                | 23,364                                 | 70,541  | 47,178     | 46,727                                 | 141,083                                       | 94,356  | 35,045                                    | 105,812                                       | 70,767     |
| Canterbury               | 141                               | 22,615                                 | 46,600  | 23,985     | 45,230                                 | 93,201  | 47,971  | 33,922                                    | 69,900  | 35,978     |
| Cherwell                 | 100                               | 24,352                                 | 50,932  | 26,580     | 48,703                                 | 101,864                                       | 53,161  | 36,527                                    | 76,398  | 39,871     |
| Chichester               | 89                                | 22,511                                 | 50,242  | 27,731     | 45,022                                 | 100,484                                       | 55,462  | 33,766                                    | 75,363  | 41,597     |
| Chiltern                 | 155                               | 30,165                                 | 53,564  | 23,399     | 60,330                                 | 107,128                                       | 46,798  | 45,248                                    | 80,346  | 35,098     |
| Crawley                  | 74                                | 28,881                                 | 58,980  | 30,099     | 57,762                                 | 117,960                                       | 60,198  | 43,321                                    | 88,470  | 45,149     |
| Dartford                 | 147                               | 28,356                                 | 52,026  | 23,670     | 56,711                                 | 104,051                                       | 47,340  | 42,533                                    | 78,038  | 35,505     |
| Dover                    | 96                                | 25,329                                 | 52,342  | 27,013     | 50,658                                 | 104,683                                       | 54,025  | 37,994                                    | 78,513  | 40,519     |
| East Hampshire           | 116                               | 21,934                                 | 47,120  | 25,186     | 43,867                                 | 94,240  | 50,373  | 32,900                                    | 70,680  | 37,780     |
| Eastbourne               | 54                                | 22,610                                 | 54,756  | 32,146     | 45,219                                 | 109,511                                       | 64,292  | 33,914                                    | 82,133  | 48,219     |
| Eastleigh                | 83                                | 22,558                                 | 51,615  | 29,058     | 45,115                                 | 103,231                                       | 58,115  | 33,836                                    | 77,423  | 43,587     |
| Elmbridge                | 17                                | 29,468                                 | 79,505  | 50,036     | 58,937                                 | 159,010                                       | 100,073 | 44,203                                    | 119,257                                       | 75,055     |
| Epsom and Ewell          | 65                                | 25,797                                 | 56,892  | 31,095     | 51,594                                 | 113,784                                       | 62,189  | 38,696                                    | 85,338  | 46,642     |
| Fareham                  | 244                               | 25,236                                 | 43,880  | 18,645     | 50,471                                 | 87,761  | 37,290  | 37,853                                    | 65,821  | 27,967     |
| Gosport                  | 156                               | 20,956                                 | 44,354  | 23,398     | 41,912                                 | 88,708  | 46,796  | 31,434                                    | 66,531  | 35,097     |
| Gravesham                | 229                               | 23,317                                 | 43,237  | 19,920     | 46,634                                 | 86,474  | 39,841  | 34,975                                    | 64,856  | 29,880     |

| South East co    | ont.                              | Single                                 | household                                     |            | Couples                                | without chile                                 | dren    | Couple                                    | s with child                                  | ren        |
|------------------|-----------------------------------|--|---|------------|--|---|---------|---|---|------------|
| Local Authority  | Rank<br>of gap<br>(out of<br>325) | Actual<br>earnings /<br>year (£, 2012) | Housing-<br>inflated<br>earnings<br>(£, 2012) | Gap<br>(£) | Actual<br>earnings /<br>year (£, 2012) | Housing-<br>inflated<br>earnings<br>(£, 2012) | Gap (£) | Actual<br>earnings /<br>year (£,<br>2012) | Housing-<br>inflated<br>earnings<br>(£, 2012) | Gap<br>(£) |
| Guildford        | 26                                | 28,564                                 | 70,869  | 42,305     | 57,127                                 | 141,737                                       | 84,610  | 42,845                                    | 106,303                                       | 63,457     |
| Hart             | 64                                | 30,607                                 | 61,836  | 31,228     | 61,214                                 | 123,671                                       | 62,457  | 45,911                                    | 92,753  | 46,843     |
| Hastings         | 188                               | 21,778                                 | 43,697  | 21,920     | 43,555                                 | 87,395  | 43,839  | 32,666                                    | 65,546  | 32,880     |
| Havant           | 199                               | 24,892                                 | 46,266  | 21,374     | 49,785                                 | 92,532  | 42,747  | 37,339                                    | 69,399  | 32,060     |
| Horsham          | 76                                | 24,939                                 | 54,849  | 29,909     | 49,878                                 | 109,697                                       | 59,819  | 37,409                                    | 82,273  | 44,864     |
| Isle of Wight UA | 254                               | 21,996                                 | 40,066  | 18,070     | 43,992                                 | 80,131  | 36,139  | 32,994                                    | 60,098  | 27,104     |
| Lewes            | 75                                | 22,740                                 | 52,767  | 30,028     | 45,479                                 | 105,535                                       | 60,056  | 34,109                                    | 79,151  | 45,042     |
| Maidstone        | 149                               | 21,887                                 | 45,518  | 23,632     | 43,774                                 | 91,037  | 47,263  | 32,830                                    | 68,278  | 35,447     |
| Medway UA        | 151                               | 22,313                                 | 45,893  | 23,579     | 44,626                                 | 91,785  | 47,159  | 33,470                                    | 68,839  | 35,369     |
| Mid Sussex       | 43                                | 23,369                                 | 58,233  | 34,864     | 46,738                                 | 116,466                                       | 69,729  | 35,053                                    | 87,350  | 52,296     |
| Milton Keynes UA | 47                                | 28,850                                 | 63,128  | 34,278     | 57,699                                 | 126,255                                       | 68,556  | 43,274                                    | 94,691  | 51,417     |
| Mole Valley      | 70                                | 36,707                                 | 67,440  | 30,733     | 73,414                                 | 134,880                                       | 61,467  | 55,060                                    | 101,160                                       | 46,100     |
| New Forest       | 133                               | 23,582                                 | 48,056  | 24,474     | 47,164                                 | 96,112  | 48,948  | 35,373                                    | 72,084  | 36,711     |
| Oxford           | 36                                | 27,056                                 | 64,444  | 37,388     | 54,111                                 | 128,888                                       | 74,776  | 40,583                                    | 96,666  | 56,082     |
| Portsmouth UA    | 140                               | 27,472                                 | 51,487  | 24,015     | 54,943                                 | 102,973                                       | 48,030  | 41,207                                    | 77,230  | 36,023     |
| Reading UA       | 62                                | 30,170                                 | 61,696  | 31,525     | 60,341                                 | 123,392                                       | 63,051  | 45,256                                    | 92,544  | 47,288     |
| Reigate&Banstead | 98                                | 34,559                                 | 61,242  | 26,683     | 69,118                                 | 122,484                                       | 53,366  | 51,839                                    | 91,863  | 40,024     |
| Rother           | 305                               | 20,046                                 | 34,626  | 14,580     | 40,092                                 | 69,253  | 29,161  | 30,069                                    | 51,940  | 21,871     |
| Runnymede        | 173                               | 36,343                                 | 58,850  | 22,507     | 72,686                                 | 117,699                                       | 45,014  | 54,514                                    | 88,275  | 33,760     |
| Rushmoor         | 99                                | 33,680                                 | 60,339  | 26,659     | 67,361                                 | 120,679                                       | 53,318  | 50,521                                    | 90,509  | 39,988     |
| Sevenoaks        | 68                                | 23,130                                 | 54,036  | 30,907     | 46,259                                 | 108,073                                       | 61,813  | 34,694                                    | 81,054  | 46,360     |
| Shepway          | 152                               | 22,532                                 | 46,050  | 23,518     | 45,063                                 | 92,100  | 47,037  | 33,797                                    | 69,075  | 35,277     |
| Slough UA        | 22                                | 33,030                                 | 77,085  | 44,055     | 66,061                                 | 154,170                                       | 88,109  | 49,546                                    | 115,627                                       | 66,082     |
| South Bucks      | 37                                | 30,836                                 | 68,176  | 37,340     | 61,672                                 | 136,352                                       | 74,680  | 46,254                                    | 102,264                                       | 56,010     |

| South East co                | nt.                               | Single                                 | household                                     |            | Couples                                | without chile                                 | dren    | Couple                                    | s with child                                  | ren        |
|------------------------------|-----------------------------------|--|---|------------|--|---|---------|---|---|------------|
| Local Authority              | Rank<br>of gap<br>(out of<br>325) | Actual<br>earnings /<br>year (£, 2012) | Housing-<br>inflated<br>earnings<br>(£, 2012) | Gap<br>(£) | Actual<br>earnings /<br>year (£, 2012) | Housing-<br>inflated<br>earnings<br>(£, 2012) | Gap (£) | Actual<br>earnings /<br>year (£,<br>2012) | Housing-<br>inflated<br>earnings<br>(£, 2012) | Gap<br>(£) |
| South Oxfordshire            | 63                                | 24,128                                 | 55,392  | 31,264     | 48,256                                 | 110,784                                       | 62,528  | 36,192                                    | 83,088  | 46,896     |
| Southampton UA               | 122                               | 24,934                                 | 49,948  | 25,014     | 49,868                                 | 99,896  | 50,028  | 37,401                                    | 74,922  | 37,521     |
| Spelthorne                   | 61                                | 35,084                                 | 66,639  | 31,555     | 70,169                                 | 133,279                                       | 63,110  | 52,627                                    | 99,959  | 47,333     |
| Surrey Heath                 | 71                                | 28,444                                 | 59,145  | 30,701     | 56,888                                 | 118,289                                       | 61,401  | 42,666                                    | 88,717  | 46,051     |
| Swale                        | 95                                | 21,216                                 | 48,316  | 27,100     | 42,432                                 | 96,632  | 54,200  | 31,824                                    | 72,474  | 40,650     |
| Tandridge                    | 150                               | 19,443                                 | 43,065  | 23,622     | 38,886                                 | 86,129  | 47,243  | 29,164                                    | 64,597  | 35,433     |
| Test Valley                  | 103                               | 24,461                                 | 50,823  | 26,362     | 48,922                                 | 101,646                                       | 52,725  | 36,691                                    | 76,235  | 39,543     |
| Thanet                       | 126                               | 18,242                                 | 43,032  | 24,791     | 36,483                                 | 86,065  | 49,581  | 27,362                                    | 64,548  | 37,186     |
| Tonbridge and<br>Malling     | 176                               | 25,501                                 | 47,995  | 22,494     | 51,002                                 | 95,989  | 44,988  | 38,251                                    | 71,992  | 33,741     |
| Tunbridge Wells              | 82                                | 26,088                                 | 55,178  | 29,090     | 52,177                                 | 110,356                                       | 58,179  | 39,133                                    | 82,767  | 43,634     |
| Vale of White<br>Horse       | 42                                | 30,191                                 | 65,214  | 35,023     | 60,382                                 | 130,428                                       | 70,046  | 45,287                                    | 97,821  | 52,534     |
| Waverley                     | 44                                | 24,393                                 | 59,254  | 34,860     | 48,786                                 | 118,507                                       | 69,721  | 36,590                                    | 88,880  | 52,291     |
| Wealden                      | 79                                | 17,701                                 | 47,216  | 29,515     | 35,402                                 | 94,431  | 59,030  | 26,551                                    | 70,824  | 44,272     |
| West Berkshire UA            | 142                               | 30,056                                 | 54,037  | 23,981     | 60,112                                 | 108,075                                       | 47,963  | 45,084                                    | 81,056  | 35,972     |
| West Oxfordshire             | 107                               | 23,322                                 | 49,096  | 25,774     | 46,644                                 | 98,191  | 51,547  | 34,983                                    | 73,643  | 38,660     |
| Winchester                   | 104                               | 27,596                                 | 53,801  | 26,205     | 55,193                                 | 107,602                                       | 52,410  | 41,395                                    | 80,702  | 39,307     |
| Windsor and<br>Maidenhead UA | 92                                | 36,504                                 | 63,851  | 27,347     | 73,008                                 | 127,702                                       | 54,694  | 54,756                                    | 95,777  | 41,021     |
| Woking                       | 144                               | 25,210                                 | 49,085  | 23,875     | 50,419                                 | 98,169  | 47,750  | 37,814                                    | 73,627  | 35,813     |
| Wokingham UA                 | 226                               | 35,069                                 | 55,146  | 20,078     | 70,138                                 | 110,293                                       | 40,155  | 52,603                                    | 82,720  | 30,116     |
| Worthing                     | 59                                | 22,792                                 | 54,507  | 31,715     | 45,583                                 | 109,014                                       | 63,430  | 34,187                                    | 81,760  | 47,573     |
| Wycombe                      | 77                                | 28,766                                 | 58,472  | 29,705     | 57,533                                 | 116,944                                       | 59,411  | 43,150                                    | 87,708  | 44,558     |



| South Wes                          | t                                 | Singl                                     | le household                                  |            | Couples v                              | vithout child                                 | ren        | Couples with children                     |   |            |  |
|------------------------------------|-----------------------------------|---|---|------------|--|---|------------|---|---|------------|--|
| Local Authority                    | Rank<br>of gap<br>(out of<br>325) | Actual<br>earnings /<br>year (£,<br>2012) | Housing-<br>inflated<br>earnings<br>(£, 2012) | Gap<br>(£) | Actual<br>earnings /<br>year (£, 2012) | Housing-<br>inflated<br>earnings<br>(£, 2012) | Gap<br>(£) | Actual<br>earnings /<br>year (£,<br>2012) | Housing-<br>inflated<br>earnings<br>(£, 2012) | Gap<br>(£) |  |
| Bath and North<br>East Somerset UA | 56                                | 23,904                                    | 55,911  | 32,007     | 47,809                                 | 111,822                                       | 64,013     | 35,857                                    | 83,866  | 48,010     |  |
| Bournemouth UA                     | 169                               | 22,282                                    | 45,168  | 22,886     | 44,564                                 | 90,337  | 45,773     | 33,423                                    | 67,752  | 34,329     |  |
| Bristol, City of UA                | 55                                | 25,995                                    | 58,076  | 32,081     | 51,990                                 | 116,152                                       | 64,162     | 38,992                                    | 87,114  | 48,122     |  |
| Cheltenham                         | 27                                | 24,346                                    | 65,736  | 41,389     | 48,693                                 | 131,472                                       | 82,779     | 36,520                                    | 98,604  | 62,084     |  |
| Christchurch                       | 46                                | 23,873                                    | 58,523  | 34,650     | 47,746                                 | 117,047                                       | 69,300     | 35,810                                    | 87,785  | 51,975     |  |
| Cornwall UA                        | 161                               | 19,271                                    | 42,441  | 23,170     | 38,542                                 | 84,882  | 46,340     | 28,907                                    | 63,661  | 34,755     |  |
| Cotswold                           | 87                                | 19,422                                    | 47,458  | 28,036     | 38,844                                 | 94,916  | 56,072     | 29,133                                    | 71,187  | 42,054     |  |
| East Devon                         | 146                               | 20,072                                    | 43,818  | 23,746     | 40,144                                 | 87,636  | 47,492     | 30,108                                    | 65,727  | 35,619     |  |
| East Dorset                        | 154                               | 21,767                                    | 45,237  | 23,470     | 43,534                                 | 90,475  | 46,941     | 32,651                                    | 67,856  | 35,205     |  |
| Exeter                             | 252                               | 23,728                                    | 41,915  | 18,187     | 47,455                                 | 83,830  | 36,375     | 35,591                                    | 62,873  | 27,281     |  |
| Forest of Dean                     | 81                                | 20,972                                    | 50,116  | 29,145     | 41,943                                 | 100,232                                       | 58,289     | 31,457                                    | 75,174  | 43,717     |  |
| Gloucester                         | 195                               | 24,866                                    | 46,495  | 21,629     | 49,733                                 | 92,991  | 43,258     | 37,300                                    | 69,743  | 32,444     |  |
| Mendip                             | 128                               | 18,330                                    | 42,960  | 24,630     | 36,660                                 | 85,919  | 49,259     | 27,495                                    | 64,440  | 36,945     |  |
| Mid Devon                          | 175                               | 18,424                                    | 40,919  | 22,495     | 36,847                                 | 81,838  | 44,991     | 27,635                                    | 61,379  | 33,743     |  |
| North Devon                        | 121                               | 19,729                                    | 44,828  | 25,099     | 39,458                                 | 89,656  | 50,198     | 29,593                                    | 67,242  | 37,649     |  |
| North Dorset                       | 246                               | 18,772                                    | 37,309  | 18,537     | 37,544                                 | 74,619  | 37,075     | 28,158                                    | 55,964  | 27,806     |  |
| North Somerset                     | 158                               | 22,979                                    | 46,310  | 23,331     | 45,958                                 | 92,620  | 46,663     | 34,468                                    | 69,465  | 34,997     |  |
| Plymouth UA                        | 200                               | 23,738                                    | 45,032  | 21,294     | 47,476                                 | 90,065  | 42,589     | 35,607                                    | 67,549  | 31,942     |  |
| Poole UA                           | 73                                | 23,686                                    | 54,212  | 30,526     | 47,372                                 | 108,423                                       | 61,051     | 35,529                                    | 81,317  | 45,788     |  |
| Purbeck                            | 102                               | 21,164                                    | 47,679  | 26,515     | 42,328                                 | 95,358  | 53,030     | 31,746                                    | 71,519  | 39,773     |  |
| Sedgemoor                          | 288                               | 21,923                                    | 37,582  | 15,659     | 43,846                                 | 75,164  | 31,318     | 32,885                                    | 56,373  | 23,488     |  |



| South West cont.               |                                   | Sing                                      | le household                                  | l          | Couples v                              | vithout child                                 | Couples with children |   |   |            |
|--------------------------------|-----------------------------------|---|---|------------|--|---|-----------------------|---|---|------------|
| Local Authority                | Rank<br>of gap<br>(out of<br>325) | Actual<br>earnings /<br>year (£,<br>2012) | Housing-<br>inflated<br>earnings<br>(£, 2012) | Gap<br>(£) | Actual<br>earnings /<br>year (£, 2012) | Housing-<br>inflated<br>earnings<br>(£, 2012) | Gap<br>(£)            | Actual<br>earnings /<br>year (£,<br>2012) | Housing-<br>inflated<br>earnings<br>(£, 2012) | Gap<br>(£) |
| South<br>Gloucestershire<br>UA | 60                                | 21,486                                    | 53,116  | 31,630     | 42,973                                 | 106,232                                       | 63,259                | 32,230                                    | 79,674  | 47,445     |
| South Hams                     | 84                                | 18,621                                    | 47,569  | 28,948     | 37,242                                 | 95,138  | 57,895                | 27,932                                    | 71,353  | 43,422     |
| South Somerset                 | 125                               | 22,464                                    | 47,298  | 24,834     | 44,928                                 | 94,597  | 49,669                | 33,696                                    | 70,948  | 37,252     |
| Stroud                         | 198                               | 24,248                                    | 45,719  | 21,472     | 48,495                                 | 91,439  | 42,944                | 36,371                                    | 68,579  | 32,208     |
| Swindon UA                     | 105                               | 25,730                                    | 51,836  | 26,107     | 51,459                                 | 103,672                                       | 52,213                | 38,594                                    | 77,754  | 39,160     |
| Taunton Deane                  | 178                               | 21,538                                    | 43,900  | 22,361     | 43,077                                 | 87,800  | 44,723                | 32,308                                    | 65,850  | 33,542     |
| Teignbridge                    | 231                               | 18,746                                    | 38,511  | 19,765     | 37,492                                 | 77,021  | 39,529                | 28,119                                    | 57,766  | 29,647     |
| Tewkesbury                     | 106                               | 26,577                                    | 52,514  | 25,937     | 53,154                                 | 105,028                                       | 51,874                | 39,866                                    | 78,771  | 38,905     |
| Torbay UA                      | 218                               | 19,068                                    | 39,515  | 20,446     | 38,137                                 | 79,030  | 40,893                | 28,603                                    | 59,272  | 30,670     |
| Torridge                       | 110                               | 16,094                                    | 41,638  | 25,544     | 32,188                                 | 83,277  | 51,089                | 24,141                                    | 62,458  | 38,317     |
| West Devon                     | 284                               | 17,404                                    | 33,253  | 15,849     | 34,809                                 | 66,506  | 31,697                | 26,107                                    | 49,879  | 23,773     |
| West Dorset                    | 164                               | 20,821                                    | 43,864  | 23,043     | 41,642                                 | 87,728  | 46,086                | 31,231                                    | 65,796  | 34,565     |
| West Somerset                  | 137                               | 23,338                                    | 47,717  | 24,379     | 46,675                                 | 95,434  | 48,758                | 35,006                                    | 71,575  | 36,569     |
| Weymouth and<br>Portland       | 93                                | 17,092                                    | 44,302  | 27,209     | 34,185                                 | 88,604  | 54,419                | 25,639                                    | 66,453  | 40,814     |
| Wiltshire UA                   | 236                               | 22,339                                    | 41,894  | 19,555     | 44,678                                 | 83,789  | 39,110                | 33,509                                    | 62,841  | 29,333     |



| West Midland                   | ds                                | Single                                 | household                                     |            | Couples w                              | vithout child                                 | lren       | Couples                                   | s with childr                                 | en         |
|--------------------------------|-----------------------------------|--|---|------------|--|---|------------|---|---|------------|
| Local Authority                | Rank<br>of gap<br>(out of<br>325) | Actual<br>earnings /<br>year (£, 2012) | Housing-<br>inflated<br>earnings<br>(£, 2012) | Gap<br>(£) | Actual<br>earnings /<br>year (£, 2012) | Housing-<br>inflated<br>earnings<br>(£, 2012) | Gap<br>(£) | Actual<br>earnings /<br>year (£,<br>2012) | Housing-<br>inflated<br>earnings<br>(£, 2012) | Gap<br>(£) |
| Birmingham                     | 217                               | 25,979                                 | 46,475  | 20,495     | 51,958                                 | 92,949  | 40,991     | 38,969                                    | 69,712  | 30,743     |
| Bromsgrove                     | 311                               | 22,667                                 | 36,677  | 14,010     | 45,334                                 | 73,353  | 28,020     | 34,000                                    | 55,015  | 21,015     |
| Cannock Chase                  | 214                               | 20,186                                 | 40,773  | 20,586     | 40,373                                 | 81,545  | 41,172     | 30,280                                    | 61,159  | 30,879     |
| Coventry                       | 272                               | 25,927                                 | 42,918  | 16,991     | 51,854                                 | 85,835  | 33,981     | 38,891                                    | 64,377  | 25,486     |
| Dudley                         | 303                               | 19,947                                 | 34,548  | 14,601     | 39,894                                 | 69,096  | 29,202     | 29,921                                    | 51,822  | 21,902     |
| East Staffordshire             | 202                               | 23,353                                 | 44,452  | 21,099     | 46,706                                 | 88,904  | 42,198     | 35,030                                    | 66,678  | 31,648     |
| Herefordshire,<br>County of UA | 205                               | 19,490                                 | 40,504  | 21,014     | 38,979                                 | 81,008  | 42,029     | 29,234                                    | 60,756  | 31,521     |
| Lichfield                      | 206                               | 22,069                                 | 43,050  | 20,981     | 44,138                                 | 86,099  | 41,962     | 33,103                                    | 64,574  | 31,471     |
| Malvern Hills                  | 269                               | 21,273                                 | 38,498  | 17,225     | 42,546                                 | 76,996  | 34,449     | 31,910                                    | 57,747  | 25,837     |
| Newcastle-under-<br>Lyme       | 210                               | 19,661                                 | 40,454  | 20,793     | 39,322                                 | 80,909  | 41,586     | 29,492                                    | 60,682  | 31,190     |
| N. Warwickshire                | 293                               | 24,331                                 | 39,867  | 15,537     | 48,662                                 | 79,735  | 31,073     | 36,496                                    | 59,801  | 23,305     |
| Nuneaton and<br>Bedworth       | 265                               | 19,661                                 | 37,106  | 17,445     | 39,322                                 | 74,212  | 34,889     | 29,492                                    | 55,659  | 26,167     |
| Redditch                       | 247                               | 22,573                                 | 41,095  | 18,522     | 45,146                                 | 82,190  | 37,043     | 33,860                                    | 61,642  | 27,783     |
| Rugby                          | 224                               | 27,082                                 | 47,191  | 20,109     | 54,163                                 | 94,382  | 40,219     | 40,622                                    | 70,786  | 30,164     |
| Sandwell                       | 256                               | 21,518                                 | 39,382  | 17,864     | 43,035                                 | 78,763  | 35,728     | 32,276                                    | 59,072  | 26,796     |
| Shropshire UA                  | 240                               | 20,140                                 | 39,211  | 19,071     | 40,279                                 | 78,422  | 38,143     | 30,209                                    | 58,816  | 28,607     |
| Solihull                       | 208                               | 26,114                                 | 47,035  | 20,921     | 52,229                                 | 94,071  | 41,842     | 39,172                                    | 70,553  | 31,381     |
| South Staffordshire            | 261                               | 19,807                                 | 37,466  | 17,659     | 39,614                                 | 74,932  | 35,319     | 29,710                                    | 56,199  | 26,489     |
| Stafford                       | 222                               | 20,680                                 | 40,901  | 20,220     | 41,361                                 | 81,801  | 40,440     | 31,021                                    | 61,351  | 30,330     |
| Staffordshire<br>Moorlands     | 186                               | 20,540                                 | 42,475  | 21,935     | 41,080                                 | 84,950  | 43,870     | 30,810                                    | 63,712  | 32,902     |



| West Midlands            | cont.                             | Single                                 | household                                     |            | Couples w                              | vithout child                                 | ren        | Couples with children                     |   |            |
|--------------------------|-----------------------------------|--|---|------------|--|---|------------|---|---|------------|
| Local Authority          | Rank<br>of gap<br>(out of<br>325) | Actual<br>earnings /<br>year (£, 2012) | Housing-<br>inflated<br>earnings<br>(£, 2012) | Gap<br>(£) | Actual<br>earnings /<br>year (£, 2012) | Housing-<br>inflated<br>earnings<br>(£, 2012) | Gap<br>(£) | Actual<br>earnings /<br>year (£,<br>2012) | Housing-<br>inflated<br>earnings<br>(£, 2012) | Gap<br>(£) |
| Stoke-on-Trent UA        | 280                               | 21,746                                 | 38,062  | 16,316     | 43,493                                 | 76,124  | 32,631     | 32,620                                    | 57,093  | 24,474     |
| Stratford-on-Avon        | 136                               | 25,854                                 | 50,246  | 24,391     | 51,709                                 | 100,492                                       | 48,783     | 38,782                                    | 75,369  | 36,587     |
| Tamworth                 | 167                               | 20,015                                 | 42,973  | 22,958     | 40,030                                 | 85,945  | 45,915     | 30,022                                    | 64,459  | 34,437     |
| Telford and Wrekin<br>UA | 245                               | 23,015                                 | 41,569  | 18,553     | 46,030                                 | 83,137  | 37,107     | 34,523                                    | 62,353  | 27,830     |
| Walsall                  | 316                               | 22,012                                 | 35,589  | 13,577     | 44,023                                 | 71,178  | 27,155     | 33,017                                    | 53,383  | 20,366     |
| Warwick                  | 221                               | 25,979                                 | 46,252  | 20,273     | 51,958                                 | 92,504  | 40,545     | 38,969                                    | 69,378  | 30,409     |
| Wolverhampton            | 295                               | 24,565                                 | 40,080  | 15,515     | 49,130                                 | 80,159  | 31,030     | 36,847                                    | 60,120  | 23,272     |
| Worcester                | 197                               | 20,992                                 | 42,610  | 21,618     | 41,985                                 | 85,221  | 43,236     | 31,489                                    | 63,916  | 32,427     |
| Wychavon                 | 193                               | 19,952                                 | 41,634  | 21,682     | 39,905                                 | 83,269  | 43,364     | 29,929                                    | 62,452  | 32,523     |
| Wyre Forest              | 192                               | 17,425                                 | 39,129  | 21,704     | 34,850                                 | 78,259  | 43,408     | 26,138                                    | 58,694  | 32,556     |



| Yorkshire and the                 | Humber                            | Single                                 | household                                     |            | Couples w                              | ithout child                                  | ren        | Couples with children                     |   |            |
|-----------------------------------|-----------------------------------|--|---|------------|--|---|------------|---|---|------------|
| Local Authority                   | Rank<br>of gap<br>(out of<br>325) | Actual<br>earnings /<br>year (£, 2012) | Housing-<br>inflated<br>earnings<br>(£, 2012) | Gap<br>(£) | Actual<br>earnings /<br>year (£, 2012) | Housing-<br>inflated<br>earnings<br>(£, 2012) | Gap<br>(£) | Actual<br>earnings /<br>year (£,<br>2012) | Housing-<br>inflated<br>earnings<br>(£, 2012) | Gap<br>(£) |
| Barnsley                          | 302                               | 22,147                                 | 36,859  | 14,712     | 44,294                                 | 73,718  | 29,425     | 33,220                                    | 55,289  | 22,069     |
| Bradford                          | 260                               | 22,786                                 | 40,447  | 17,661     | 45,573                                 | 80,895  | 35,322     | 34,180                                    | 60,671  | 26,491     |
| Calderdale                        | 228                               | 23,327                                 | 43,255  | 19,928     | 46,654                                 | 86,510  | 39,856     | 34,991                                    | 64,883  | 29,892     |
| Craven                            | 227                               | 20,290                                 | 40,324  | 20,034     | 40,581                                 | 80,649  | 40,068     | 30,436                                    | 60,487  | 30,051     |
| Doncaster                         | 296                               | 22,334                                 | 37,728  | 15,394     | 44,668                                 | 75,456  | 30,788     | 33,501                                    | 56,592  | 23,091     |
| East Riding of<br>Yorkshire UA    | 262                               | 21,424                                 | 38,956  | 17,532     | 42,848                                 | 77,912  | 35,064     | 32,136                                    | 58,434  | 26,298     |
| Hambleton                         | 268                               | 21,507                                 | 38,755  | 17,248     | 43,014                                 | 77,510  | 34,495     | 32,261                                    | 58,132  | 25,872     |
| Harrogate                         | 120                               | 20,275                                 | 45,387  | 25,112     | 40,550                                 | 90,775  | 50,225     | 30,412                                    | 68,081  | 37,669     |
| Kingston upon<br>Hull, City of UA | 290                               | 21,830                                 | 37,455  | 15,626     | 43,659                                 | 74,910  | 31,251     | 32,744                                    | 56,183  | 23,438     |
| Kirklees                          | 248                               | 21,154                                 | 39,628  | 18,475     | 42,307                                 | 79,257  | 36,949     | 31,730                                    | 59,442  | 27,712     |
| Leeds                             | 292                               | 25,350                                 | 40,916  | 15,566     | 50,700                                 | 81,833  | 31,133     | 38,025                                    | 61,375  | 23,350     |
| North East<br>Lincolnshire UA     | 276                               | 22,334                                 | 38,931  | 16,597     | 44,668                                 | 77,862  | 33,194     | 33,501                                    | 58,397  | 24,896     |
| North Lincs UA                    | 207                               | 24,721                                 | 45,655  | 20,934     | 49,442                                 | 91,310  | 41,868     | 37,081                                    | 68,482  | 31,401     |
| Richmondshire                     | 135                               | 19,240                                 | 43,661  | 24,421     | 38,480                                 | 87,322  | 48,842     | 28,860                                    | 65,491  | 36,631     |
| Rotherham                         | 299                               | 22,090                                 | 37,146  | 15,057     | 44,179                                 | 74,293  | 30,114     | 33,134                                    | 55,720  | 22,585     |
| Ryedale                           | 257                               | 20,389                                 | 38,207  | 17,818     | 40,778                                 | 76,414  | 35,636     | 30,584                                    | 57,311  | 26,727     |
| Scarborough                       | 309                               | 19,989                                 | 34,142  | 14,153     | 39,978                                 | 68,284  | 28,306     | 29,983                                    | 51,213  | 21,230     |
| Selby                             | 129                               | 24,482                                 | 49,066  | 24,584     | 48,963                                 | 98,132  | 49,169     | 36,722                                    | 73,599  | 36,877     |
| Sheffield                         | 172                               | 23,369                                 | 45,890  | 22,521     | 46,738                                 | 91,780  | 45,042     | 35,053                                    | 68,835  | 33,781     |



| Yorkshire and the Humber |          | Single household                  |  |   | Couples without children |  |   | Couples with children |   |   |            |
|--------------------------|----------|-----------------------------------|--|---|--------------------------|--|---|-----------------------|---|---|------------|
| Local A                  | uthority | Rank<br>of gap<br>(out of<br>325) | Actual<br>earnings /<br>year (£, 2012) | Housing-<br>inflated<br>earnings<br>(£, 2012) | Gap<br>(£)               | Actual<br>earnings /<br>year (£, 2012) | Housing-<br>inflated<br>earnings<br>(£, 2012) | Gap<br>(£)            | Actual<br>earnings /<br>year (£,<br>2012) | Housing-<br>inflated<br>earnings<br>(£, 2012) | Gap<br>(£) |
| Wake                     | efield   | 308                               | 22,610                                 | 36,855  | 14,245                   | 45,219                                 | 73,710  | 28,491                | 33,914                                    | 55,282  | 21,368     |
| York                     | k UA     | 179                               | 23,436                                 | 45,786  | 22,350                   | 46,873                                 | 91,573  | 44,700                | 35,155                                    | 68,679  | 33,525     |

