



## Cleaning up after the 2019/2020 Australian bushfires

Fire and Rescue NSW were there to fight the fires. Now the bushfires have been brought under control, they're helping the recovery process.

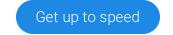






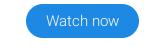
# Faster processing with Pix4Dmapper 4.5

The updates to our flagship software mean Pix4Dmapper 4.5 is the fastest version of Pix4Dmapper yet.



## Pix4Dmapper for collision reconstruction [Webinar]

After a traffic incident, it's up to the authorities to discover exactly what went wrong. Drones can help.

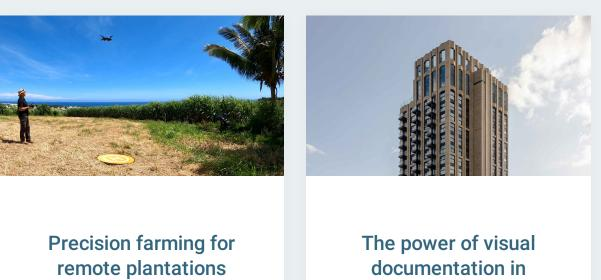




## How to slow the spread of wildfires

Most wildfire responses are reactive, with the focus on putting fires out. The Wildfire Aversion by Forecast and Early Response System aspires to something different: not only halting the spread of on-going fires, but also providing a proactive assessment of imminent fires before they start.





construction

On top of all the typical construction project challenges, VolkerWessels had to also meet the requirements of a new quality assurance law.

Overcome it all

# The tiepoint: links and more

- [Webinar] Indoor 3D Modeling: Applications & Implications | Flyability
- <u>Canada approves first UAV beyond-visual-line-of-sight flight | Flight Global</u>
- Drone rescue operation: two DJI Phantom 4s get stuck in 140-foot-high trees | DroneDJ
- The world has to adapt to COVID-19. So do we | Pix4D

Drones and multispectral data are

not here to replace the "boots on the

ground" but rather give an extra level of certainty and prevent the potential

loss of a significant portion of a crop.

Take off



