Offshore Wind Evidence + Change Programme

# Offshore Wind Evidence + Change Programme Programme Steering Group Meeting

Tuesday 23<sup>rd</sup> May 2023



Offshow Wind +Cha Progra

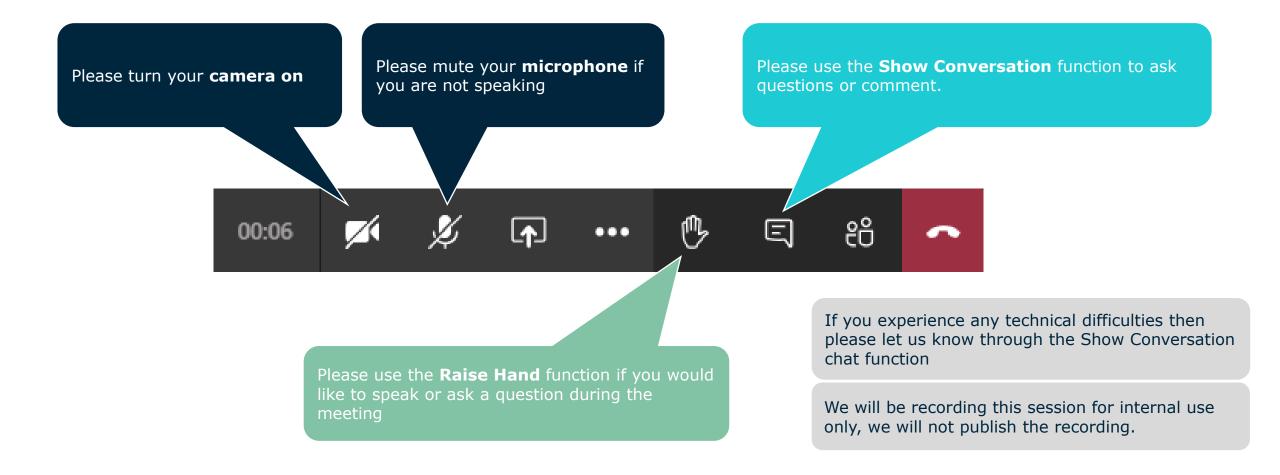
Offshore Wind Evidence + Change Programme

# Welcome

Chair: Olivia Thomas

Head of Marine Planning, The Crown Estate

### Taking part in today's meeting – for virtual attendees





# Safety moment

Will Apps, Head of Marine Development, The Crown Estate



# Agenda

Time	Event	Speakers
10.00 - 10.10	Welcome from Chair	Olivia Thomas, Head of Marine Planning, The Crown Estate
	Safety moment	Will Apps, Head of Marine Development, The Crown Estate
10.10 - 10.30	Programme and project updates	Mandy King, OWEC Programme Manager, The Crown Estate Nick Salter, Offshore Renewables Lead, Marine and Coastguard Agency
10.30 - 11.10	Section: Offshore wind policy directions across devolved govts	
	Update on Scottish policy priorities	Mike Palmer, Deputy Director, Marine Planning and Policy, Marine Scotland
	Update on Welsh policy priorities	Alice Teague, Deputy Director, Marine, Fisheries & Biodiversity Division at Llywodraeth Cymru / Welsh Government
	Update on Northern Ireland policy priorities	Dr Koichi Samuels, Offshore Renewable Energy Deputy Principal, Department for Economy NI Dr Liz Pothanikat, Senior Scientific Officer, Department of Agriculture, Environment and Rural Affairs NI
11.10 - 11.25	Q&A and discussion	
11.25 - 11.30	Break	
11.30-12.10	Section: Summer of surveys	
	Project updates on surveys taking place this summer	Hannah Reed, Natural England, Dr Sue O'Brien, Marine Scotland, Dr Francis Daunt, UK Centre for Ecology & Hydrology, Katrien Van Landeghem, Bangor University and Dr Benjamin Williamson, Environmental Research Institute.
	Discussion on fieldwork risks and opportunities	Led by Chair
12.10 - 12.20	Q&A and discussion	
12.20 - 12.30	Chair's closing remarks	Olivia Thomas, Head of Marine Planning, The Crown Estate
12.30	CLOSE	



Offshore Wind Evidence + Change Programme

# Programme & Project updates

Mandy King, OWEC Programme Lead The Crown Estate

### Headlines

### **Overview**

- £44m committed of the £50M budget
- Over 40 projects see project dashboard https://sftp.thecrownestate.co.uk/WebInterface/login.html
- Programme end date extended to Dec 2028

### Since our February meeting

- Two projects kicked off:
- Protected environmental features risk appraisal TCE with NIRAS
- Seabird Census (understanding impacts of avian flu) led by the RSPB
- Funding agreed and contracts being finalised for 6 others
- £2M increased investment in ECOWind
- Two projects completed:
- North Sea Prehistory Research and Management Framework Revision - led by Historic England
- Red Throated Diver Energetics Study led by JNCC

### In the pipeline ...

- A new floating offshore wind marine environment research programme?
- An update to our website
- Another project call in September 2023
- Development of the Offshore Wind Evidence and Knowledge Hub (OWEKH) with a focus on the digital tool and establishment of the Community of Practice ahead of launch in July 2023
- A Navigation Safety project ...



# Update on Navigation

# Safety project

Nick Salter, Offshore Renewables Lead, Marine and Coastguard Agency





# Offshore wind policy directions across Devolved Administrations

- Update on Scottish policy priorities Mike Palmer, Deputy Director, Marine Planning and Policy, Marine Scotland
- Update on Welsh policy priorities Alice Teague, Deputy Director, Marine, Fisheries & Biodiversity Division at Llywodraeth Cymru / Welsh Government
- Update on Northern Ireland policy priorities Dr Koichi Samuels, Offshore Renewable Energy Deputy Principal, Department for Economy NI and Dr Liz Pothanikat, Senior Scientific Officer, Department of Agriculture, Environment and Rural Affairs NI

# Update on Scottish policy

# priorities

Mike Palmer, Deputy Director, Marine Planning and Policy, Marine Scotland



# Ambitious development pipeline

Berwick Bank – 4.1GW ScotWind (20 projects) – 27.6GW INTOG (13 projects) – 5.4GW



# Strategic Policy and Planning Framework

# Energy strategy and just transition plan Iterative Plan Review National Marine Plan 2



# Policy focus on:

# Regulatory reform – HRA and EIA Streamlining consenting processes Readying the grid Maximising supply chain opportunities Just transition



# Update on Welsh policy

# priorities

Alice Teague, Deputy Director, Marine, Fisheries & Biodiversity Division at Llywodraeth Cymru / Welsh Government



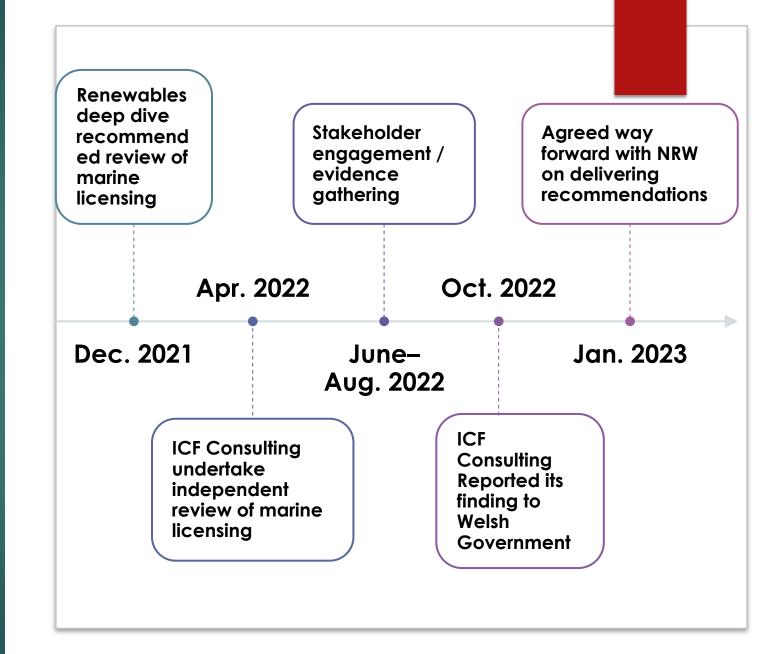
# Review of Marine Licensing

# OWEC 23rd May

# Ministers Expectations

 ENABLING PROCESS
 QUICKER DECISIONS
 LEARN BY DOING/ADAPTIVE MANAGEMENT
 ROBUST APPLICATIONS
 SHARING DATA AND EVIDENCE

# Context



# **Headline Messages**

- Independent review, informed by stakeholder evidence and review of NRW processes
- No fundamental issues with the legislative process
- Areas of good practice in NRW's delivery has been identified
- Pre-application process facilitates an efficient process and timely decisions
- Developers have a role to play in providing good quality applications
- Improvements can be made to make the process more enabling and better understood by applicants

# Strategic Recommendations

### DISTINCT CORPORATE IDENTITY FOR MARINE LICENSING

STRATEGIC APPROACH TO PLANNING AND RESOURCING TO MEET FUTURE DEMAND

IMPROVEMENTS IN TRANSPARENCY, CLARITY OF PROCESS AND EFFICIENCY

COLLABORATIVE WORKING PRACTICES AND GREATER FOCUS ON CREATING AN ENABLING CULTURE

**CLARITY ON ROLES AND FUNCTIONS IN MARINE LICENSING** 

STRATEGIC FRAMEWORK AND OPERATIONAL GUIDANCE TO INCREASE CONFIDENCE AND COMPETENCE IN USING BEST AVAILABLE EVIDENCE AND SOUND SCIENCE

# Next Steps

HIGH-LEVEL SUMMARY REPORT AND WRITTEN STATEMENT PUBLISHED WRITTEN STATEMENT: REVIEW OF MARINE LICENSING IN WALES (17 MAY 2023) GOV.WALES

### ACTION PLAN TO TAKE FORWARD RECOMMENDATIONS

**NRW REPORTS TO MINISTER ON DELIVERY** 

# Update on Northern Ireland policy priorities

Dr Koichi Samuels, Offshore Renewable Energy Deputy Principal, Department for Economy NI

Dr Liz Pothanikat, Senior Scientific Officer, Department of Agriculture, Environment and Rural Affairs NI





# Offshore Renewable Energy Action Plan



Koichi Samuels – Offshore Renewable Energy Policy Lead Department for the Economy – Energy Group




# Energy strategy for Northern Ireland - Path to Net Zero Energy

### Net zero and affordable renewable energy.

- 56% reduction in Northern Ireland's energy-related em
- Double NI's low carbon and renewable energy economy to more than £2bn turnover.
- 70% renewable electricity consumption target raised to 80% by the Climate Change Act (NI) 2022

### 1GW of offshore wind from 2030 target.





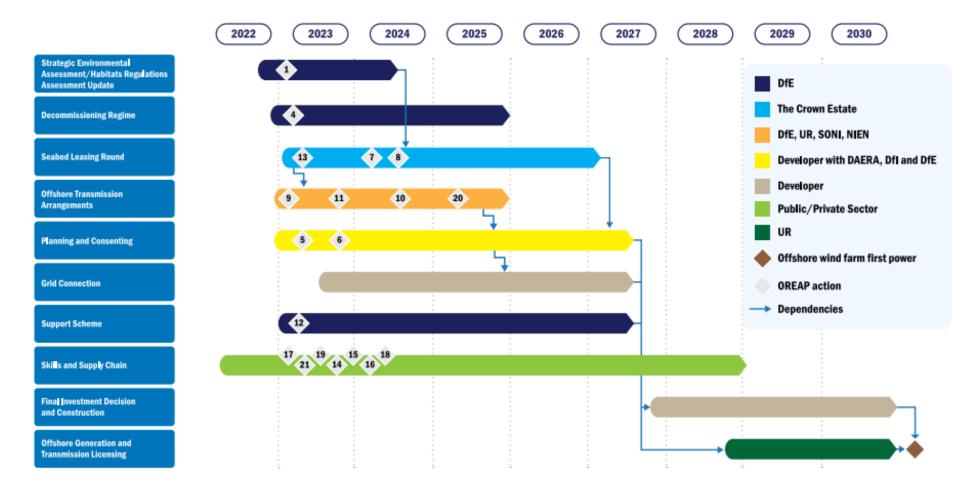
### Offshore Renewable Energy Action Plan (OREAP)

- OREAP Steering Group, OREAP Working Groups, OREF, Critical path workshops established and held throughout 2022.
- 56 expert stakeholders from 22 organisations inputted through this engagement.
- Draft OREAP public consultation published 21 December 2022.





### Indicative timeline for offshore wind development in Northern Ireland



Creating a globally competitive economy that works for everyone

# **Marine Planning in Northern Ireland**

Liz Pothanikat Marine and Fisheries Division Department of Agriculture, Environment and Rural Affairs (DAERA) Northern Ireland



**Sustainability** at the heart of a living, working, active landscape valued by everyone.

### Marine planning in Northern Ireland cont.

- DAERA has also recently developed an Environment Strategy and a Green Growth Strategy and the Marine Plan has been revised to ensure it accords with these publications.
- The future sustainable and self-sufficient production of energy is reflected in the NI Energy Strategy Action Plan 2022. The energy policies of the Marine Plan have been updated to recognise the need to deliver development of offshore renewable energy projects that support the ambition to deliver 1GW of offshore wind from 2030.
- Despite NI political uncertainties, DAERA remain committed to delivering a Marine Plan for Northern Ireland, with associated Assessments and Modification Statement, to be approved by Minister, NI Executive and SoS Defra, for finalisation, publication, and adoption by December 2023.



**Sustainability** at the heart of a living, working, active landscape valued by everyone.

### Marine planning in Northern Ireland

- The Draft Marine Plan for Northern Ireland, and accompanying iterative assessments, was published for public consultation in 2018.
- The draft Marine plan is a material consideration in all planning decisions.
- Received consultation responses have been considered and actioned where appropriate
- Marine Plan has had to reconsider recent introduction of NI key legislation and strategies
- It has been reviewed to ensure it conforms with the NI Executive's 'New Decade, New Approach' document and the climate change duties and obligations that were introduced through the Climate Change Act (Northern Ireland) 2022.



**Sustainability** at the heart of a living, working, active landscape valued by everyone.

# **Q&A and DISCUSSION**

11.10 - 11.20



# **Break Time**

See you in 5 minutes



### Welcome Back



Offshore

# Wind Evidence + Change Programme

### Summary of surveys

- Project updates on surveys taking place this summer Hannah ٠ Reed, Natural England, Dr Sue O'Brien, Marine Scotland, Dr Francis Daunt, UK Centre for Ecology & Hydrology, Katrien Van Landeghem, Bangor University and Dr Benjamin Williamson, Environmental Research Institute.
- Discussion on fieldwork risks and opportunities led by Chair ٠

Project updates on surveys taking place this summer Hannah Reed, Natural England Dr Sue O'Brien, Marine Scotland Dr Francis Daunt, UK Centre for Ecology & Hydrology Katrien Van Landeghem, Bangor University Dr Benjamin Williamson, Environmental Research Institute.



# POSEIDON

Hannah Reed, Natural England



### **POSEIDON Summer Surveys**

**Project aim:** To provide tools to inform offshore wind planning, to minimise impacts on the natural environment through avoidance and early awareness of likely mitigation / compensation needs, allowing expansion of offshore wind.

### **POSEIDON** summer surveys:

- 1. Digital Aerial Surveys (still images) of seabirds and marine mammals in the Celtic Sea and North Sea (May and August).
- 2. Mobilisation for seabird and marine mammal Digital Aerial Surveys of the east coast of Shetland.
- 3. Seabed habitat surveys using grab sampling in the English Channel and Celtic Sea. Drop Down Video in 13 priority stations of Milford Haven.

Natural England mNCEA surveys:

 Repeat 2 or 3 digital aerial surveys of Berwick to St Mary's MCZ between May and July 2023 (plus shore-based counts and citizen scientist recording of eiders via Eider Aware app).

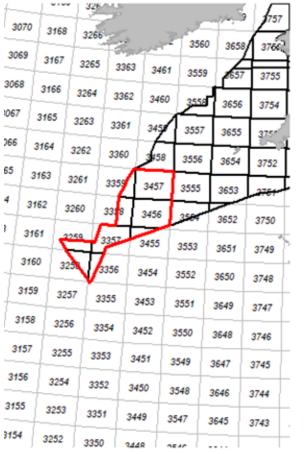




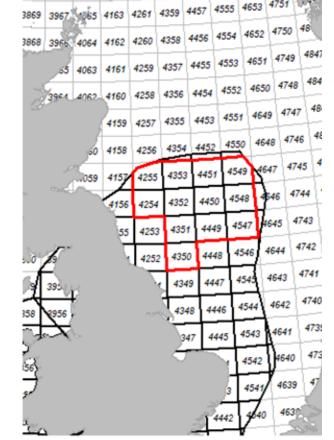


### POSEIDON survey areas – Seabirds and Marine Mammals

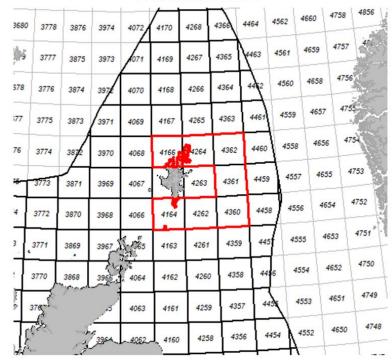
#### Celtic Sea

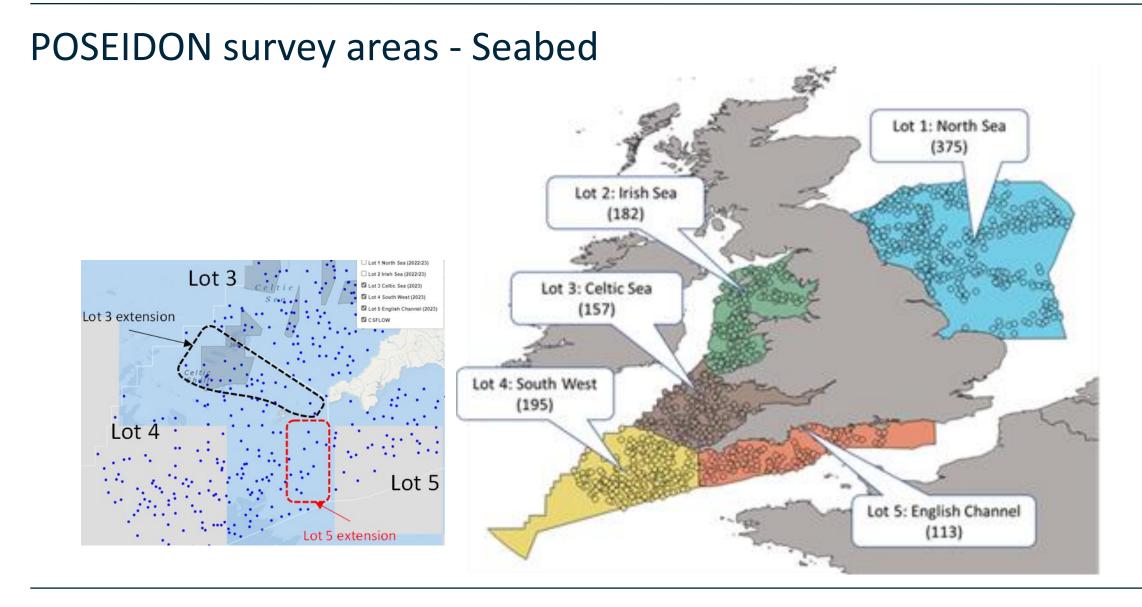


#### North Sea



**Northern Isles** 





## PrePARED

Dr Sue O'Brien, Marine Scotland





## Surveys to be undertaken during Summer 2023 include;

What	Where	When
Fisheries acoustic surveys	Moray Firth Firth of Forth	June – July July
Baited Remote Underwater Video (BRUV)/Fish trap surveys	Firth of Forth	July – August
Unbaited camera surveys	Moray Firth	September
Catch and tag gadoid fish	Moray Firth	March September
Deploy construction Passive Acoustic Monitoring (PAM) array	Moray Firth	Deploy in August Retrieve after Jan 2024

## ECOWINGS

Dr Francis Daunt, UK Centre for Ecology & Hydrology





## Ecosystem Change, Offshore Wind, Net Gain and Seabirds (ECOWINGS): data collection

Francis Daunt<sup>1</sup> & Paul Fernandes<sup>2</sup>







Natural Environment Research Council

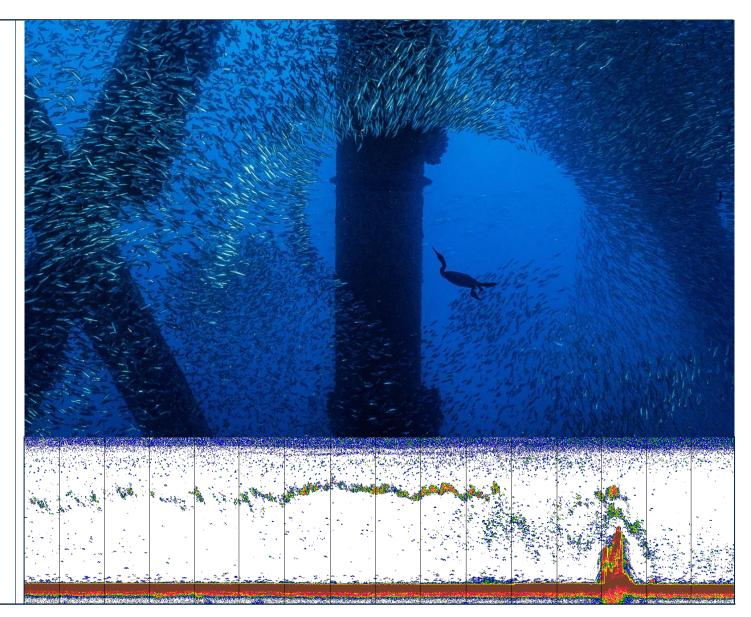


# Ecowings WP2: Data collection on seabird prey

Objectives:

To collect **acoustic survey** data, on **fish** density and distribution:

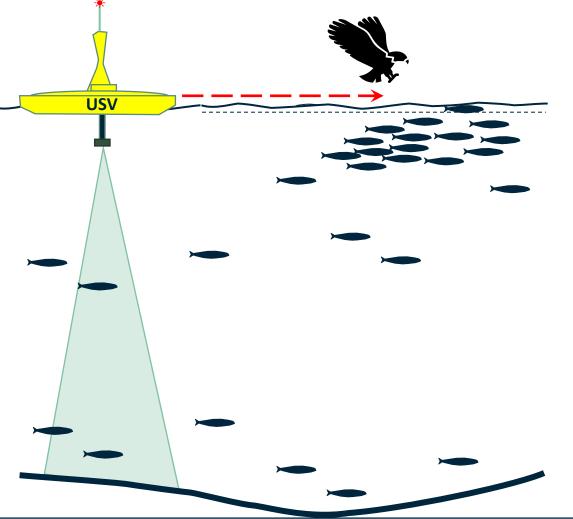
- 1. As **coincident** as possible, in space and time, with **seabird** data
- 2. Inside and outside operational offshore wind farms;
- 3. At the **sea surface**, free from localised avoidance effects, to determine fish school structure, patch dynamics, and distribution where seabirds forage.



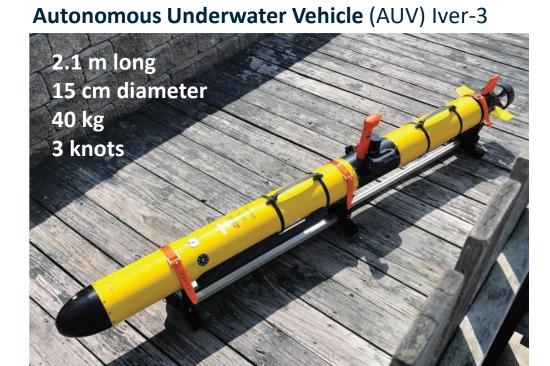
## We will use unique sampling platforms: 1) USV



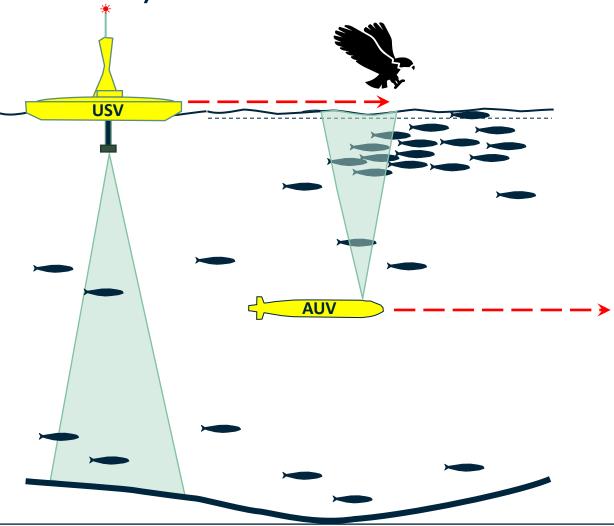




## We will use unique sampling platforms: 2) AUV







Draws on our previous experience working with these vehicles in offshore windfarms

# INSITE

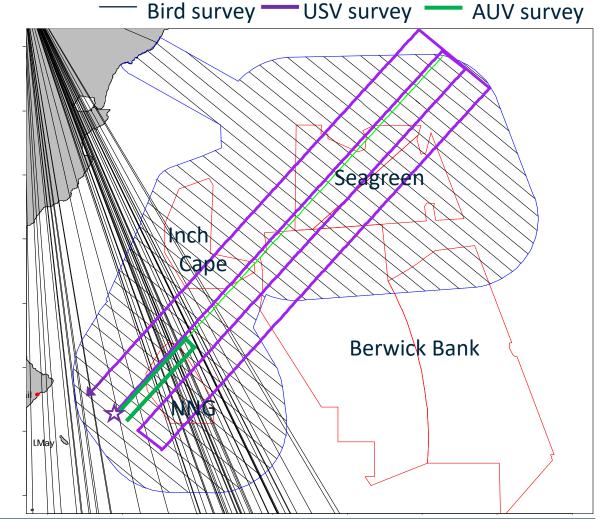
W



## Sampling several windfarms off E. Scotland

Surveys in 2023<sup>2</sup>, 2024<sup>1</sup> & 2025<sup>1</sup> Monthly: April<sup>1</sup>/July<sup>2</sup> – September 3 day survey





Katrien Van Langehem, Bangor University





«Cee

-EnBW Ö

RWE

🞆 eni.co

intertek

Orsted

CHI SHETLANI

Swansea University Prifysgol Abertawe

PARTRAC

Cyfoeth Naturiol C Natural Resources Manistre Rowner Cyfraeth Carlos

COOPER

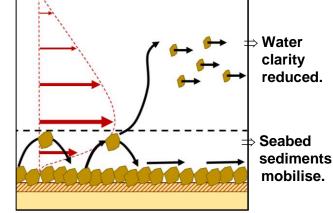
The Wild Trusts

#### ECOWind-ACCELERATE project (Aug '22 -> Aug '26):

Ecological implications of accelerated seabed mobility around windfarms

**PI: Katrien Van Landeghem** 

1. Sea levels + windfarms: Changing bed stress



2. Seabed is often mixture of ≠ grain sizes.
 Mobilisation brings a change in seabed
 composition + how it supports habitats.



3. Some animals love mixed bed.
Sandeels only like pure sand...
=> complex impacts on ecosystem.





Offshore Wind Evidence + Change Programme

> National Oceanography Centre

hrwallingford



giving nature a home





Funded nstitutes:

4. Seabirds dive to seabed for food.
Will they get what they expected?...
Yes => energy gained
No => energy lost => danger to chicks





5. We will discover relationships between
 seabed mobility – habitat – prey – predator.
 => Future E Irish Sea in 2050 and 2100?

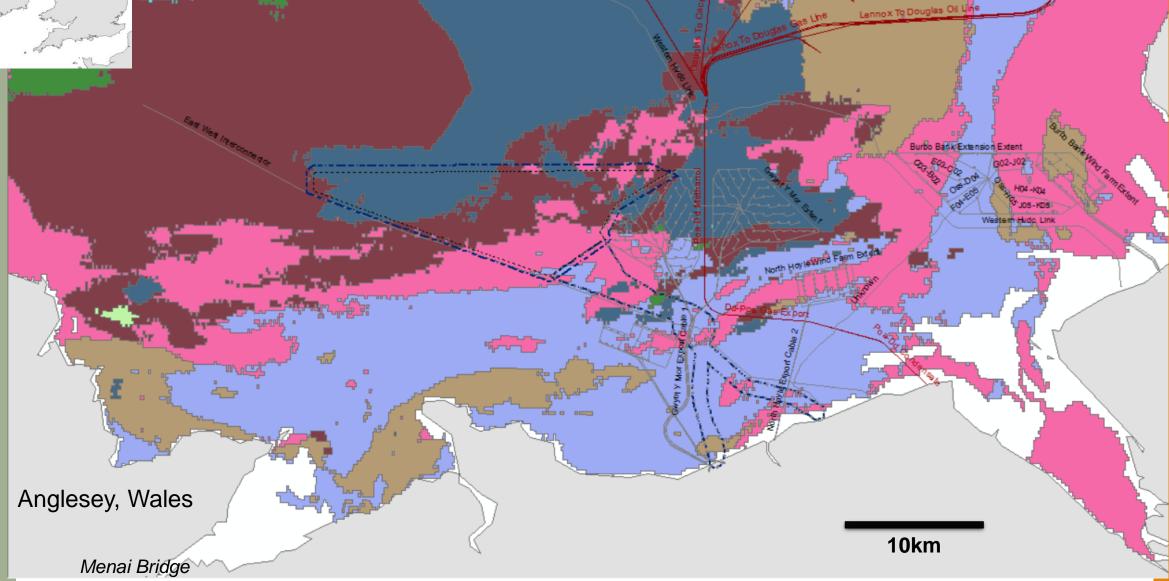




#### Survey activity and plans

OneBenthic habitats

49

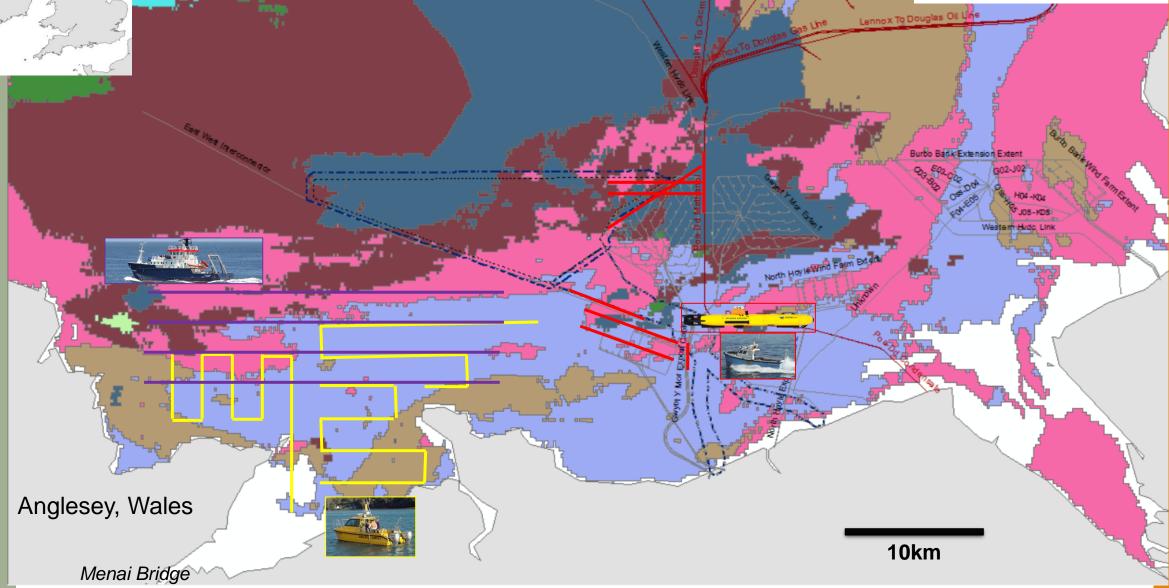


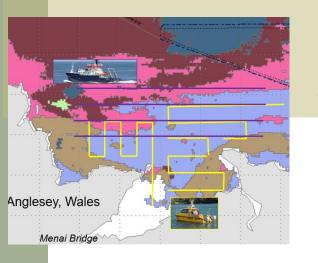


#### **Survey activity and plans**

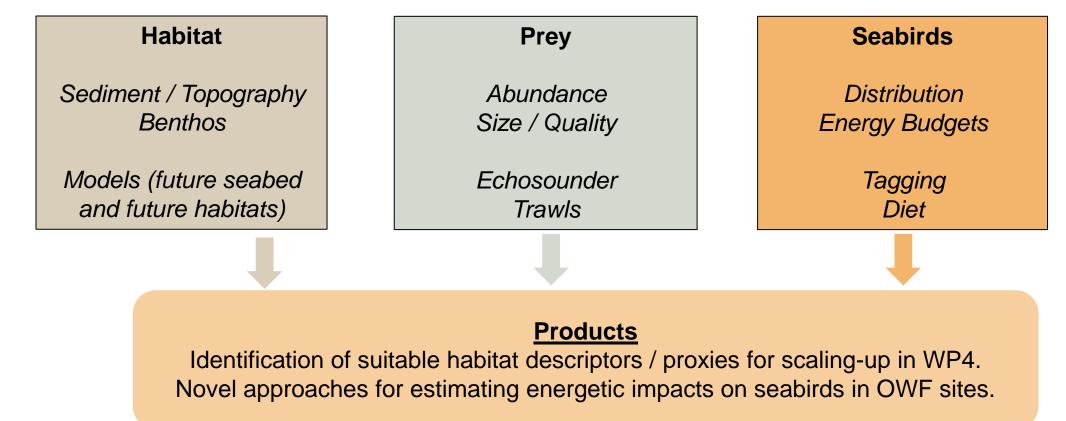
OneBenthic habitats

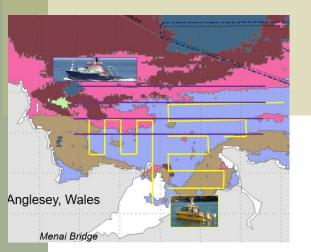
A1 A2a A2b B1b C1a C1a D1 D2a D2a D2a D2b D2d





Exploit Puffin Island scenario (small foraging range, convenient, baseline knowledge). Measure <u>all components</u> of habitat to seabirds. Use prey availability to validate habitat associations. Estimate net energy-gains across habitats.





Survey activity and plans: habitat – fish – seabirds

Demersal feeding European shag and common guillemot. Concurrent collection of prey and seabird datasets around Puffin Island. Focussing in areas known to be exploited by these populations. Activities divided into 2 periods / approaches based on existing knowledge...





May 2023

10 visits to Puffin Island for tag deployments 9 days offshore, 24 trawls (9-19 May)

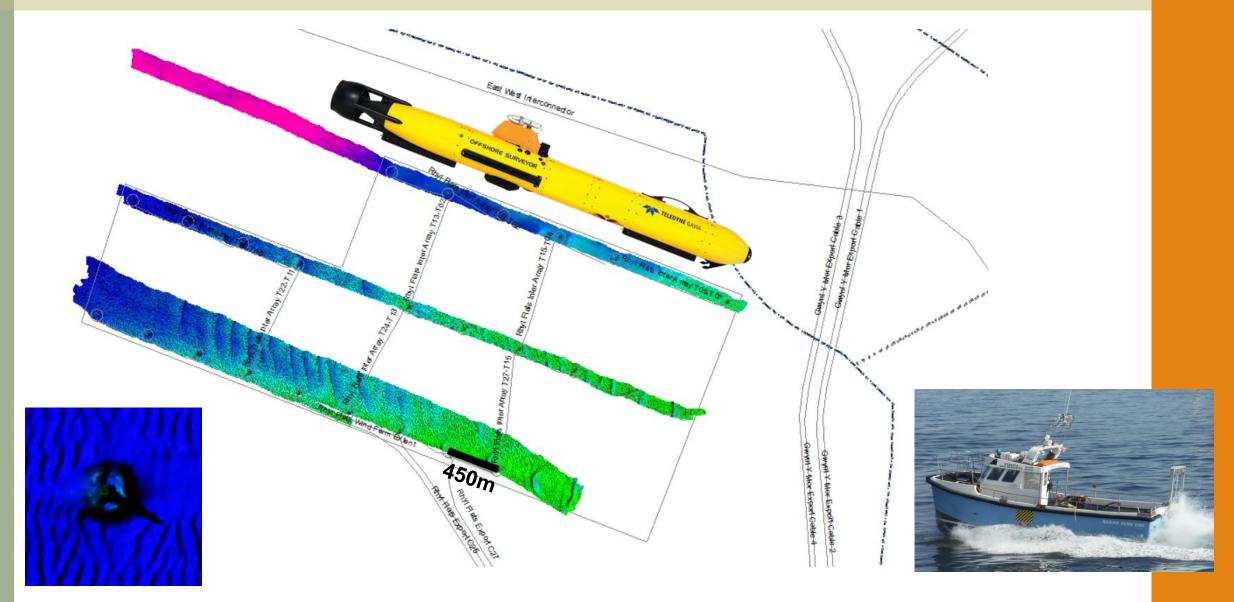
Conwy Bay & Constable Bank RV Macoma **Common Guillemot** 

17-25 June 2023

7d (18-24 June) + tag deployments

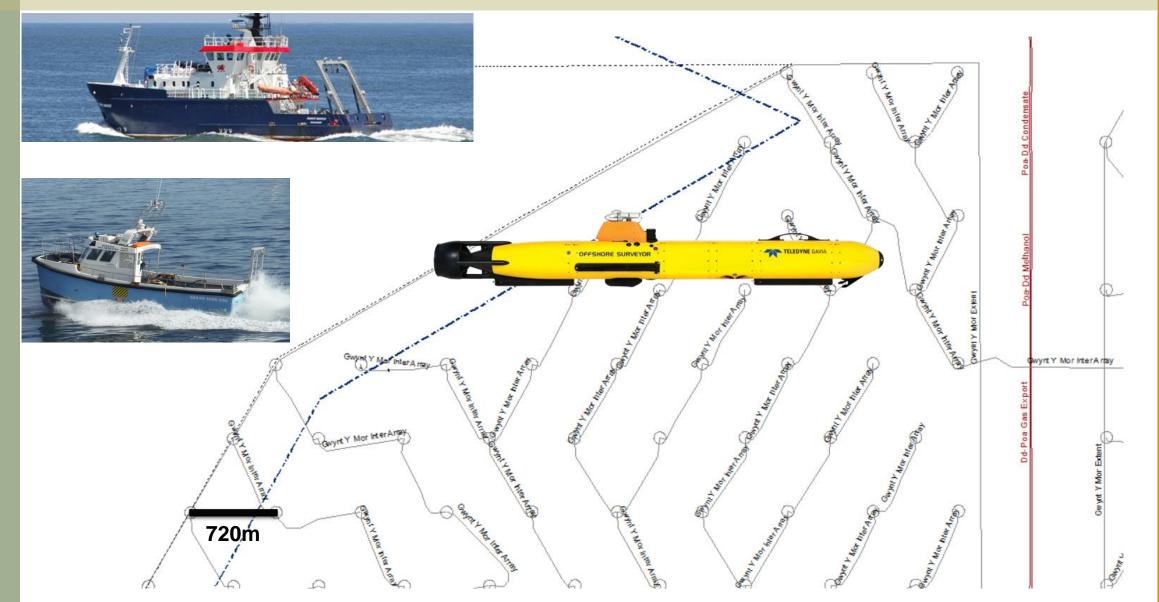
Outer Conwy & Red Wharf Bay RV Prince Madog + Sarah Jane Too

ECOWind





#### Survey activity and plans: AUV Gavia near windfarm infrastructure

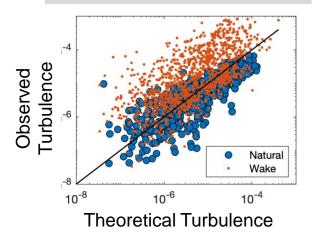



#### Survey activity and plans: digital twinning of flow + bed stress in wake


#### **OWF Turbulent Wakes**

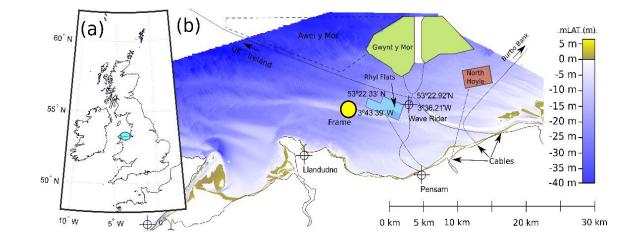
**ECOWind** 

High variability in turbulent mixing: natural vs wake





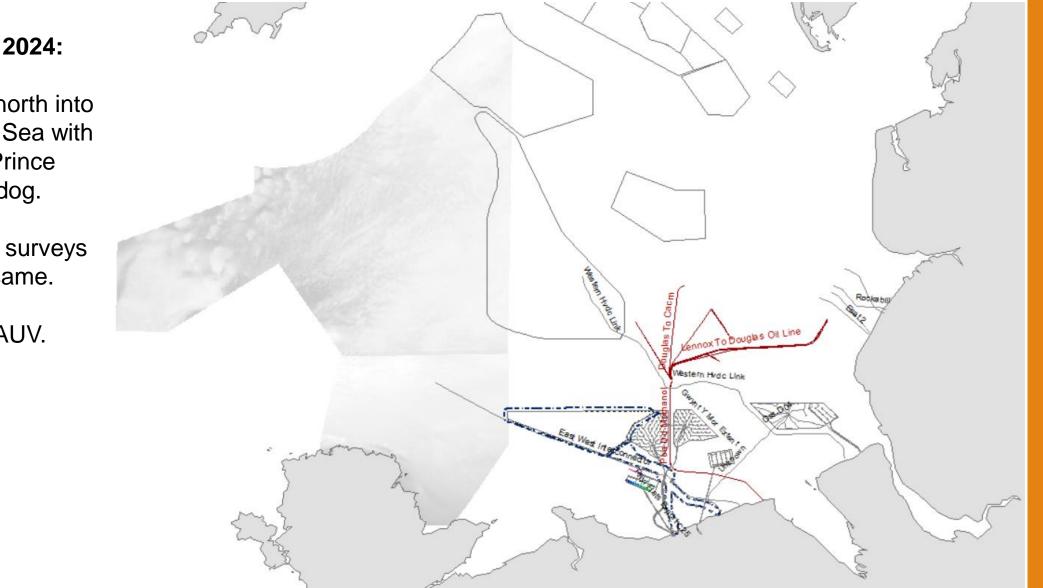






56

#### Survey activity and plans: June 2024



June 2024:

Further north into the Irish Sea with **RV** Prince Madog.

Seabird surveys the same.

No AUV.

## ECOWind - PELAgIO

Dr Benjamin Williamson, Environmental Research Institute



## ECOWind PELAgIO Physics-to-Ecosystem Level Assessment of Impacts of Offshore Wind Farms





## **ECOWind**



**AREA 1** observing inter-species interactions, population dynamics and viability



**AREA 2** enhancing marine observations

WP2 Prey-to-predator understanding of fish availability providing foraging opportunities

WP1 Physical effects from OWFs

on primary production and ocean

health, locally, regionally, shelf-

wide, and in response to climate



**AREA 3** informing marine policy and management solutions

WP3 Ecosystem-level cumulative effects on populations and tools for assessing trade-offs to inform policy Bottom-up and Climate Change

Planktivorous Fish

Direct topdown: inc windfarms and fishing




**PELAgIO** 

change



## PELAgIO 1<sup>st</sup> Field season (Summer 2023 – May Deployments)



Benjamin Williamson, UHI




## **Survey Rationale**

To provide data for WP1 (oceanographic understanding of changes to mixing, and FVCOM + ERSEM parameterisation) and WP2 (temporally predictable prey/fish behaviour)

- Deploy UHI (500 m), MSS and NOC moorings (equidistant between 1 and 3 km)
- 2. CTD calibrations and water sampling for site understanding and for interpreting glider and moorings data
- 3. Underway TSG (taking calibration samples for salinity and chlorophyll at selected stations)
- 4. Underway EK60 echosounder along the CTD survey track
- 5. Seabird survey during daylight hours along the CTD survey track





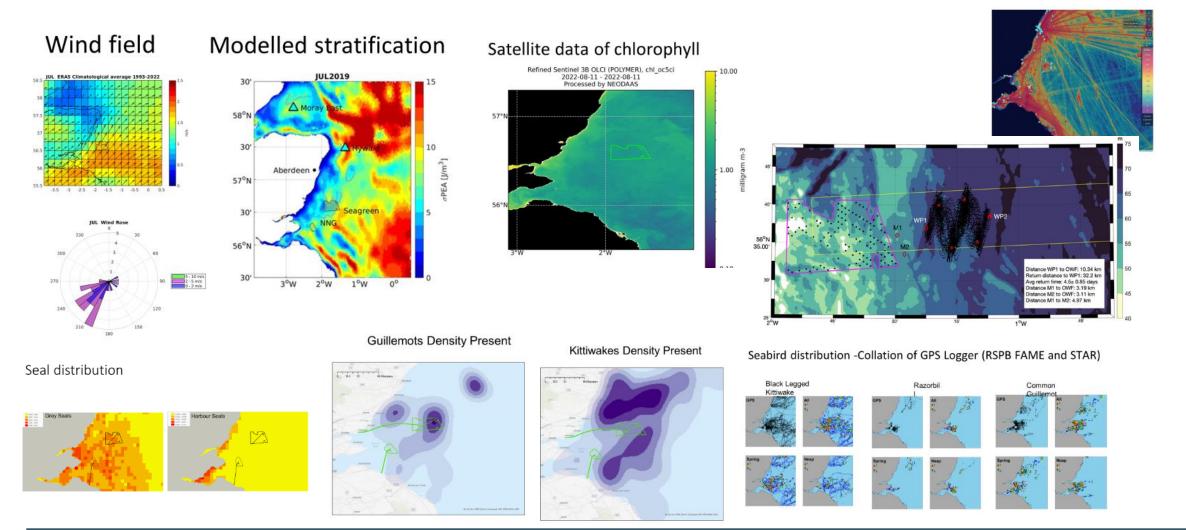


Benjamin Williamson, UHI

### Background data for site selection and survey design

W

Marine traffic




Benjamin Williamson, UHI

# Moorings: Duty cycled 10-20 minutes/hour to last until Aug

#### \* UHI fish mooring to move to 50 m away from turbine in July



MSS



W

UHI

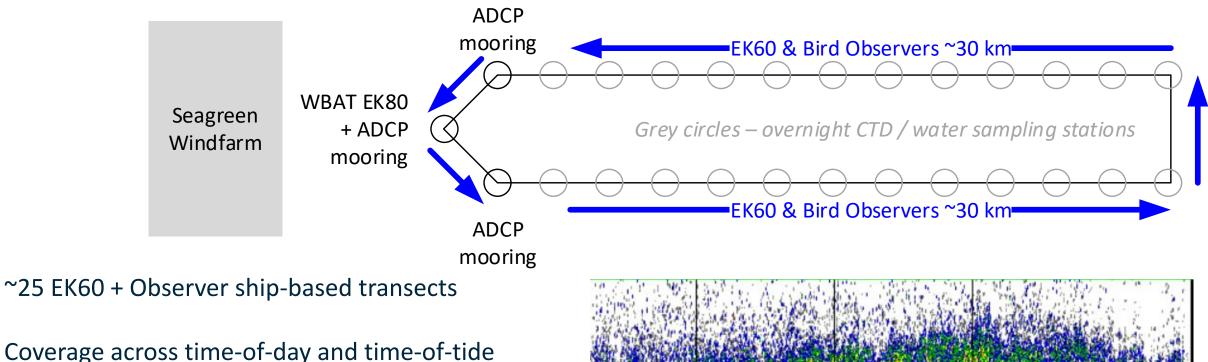
NOC





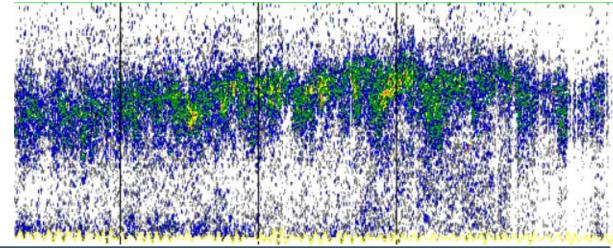
Benjamin Williamson, UHI

#### Ship-based EK60 and Observers (*spatial*) plus upward-facing EK80 lander (temporal)



Plus night-time EK60 across CTD stations

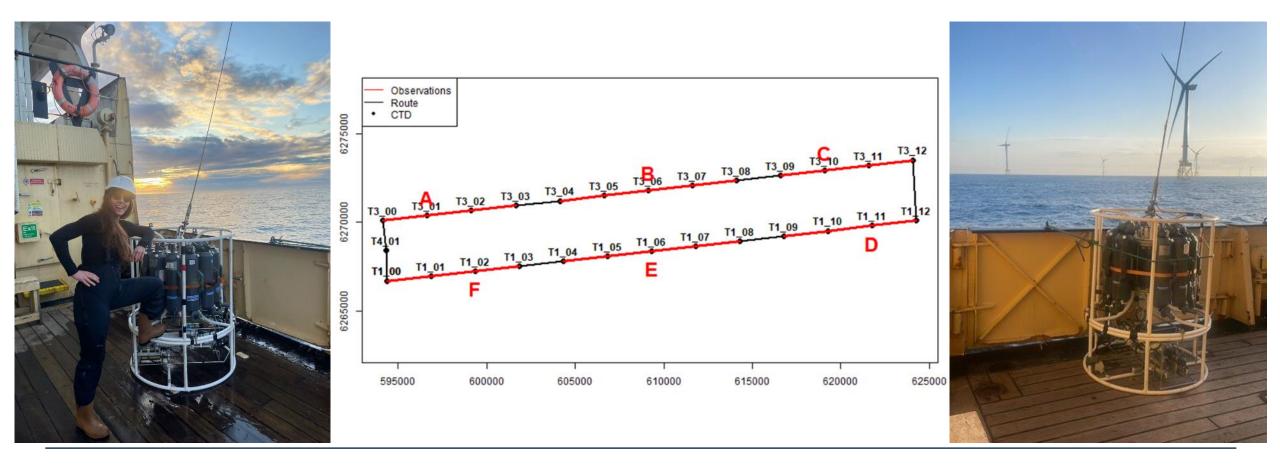
Spatial coverage to complement moorings





Benjamin Williamson, UHI

## CTDs to calibrate moorings, gliders and site understanding



W


Charlotte Williams, NOC

chwill@noc.ac.uk

# PELAgIO 2023 NOC Gliders & Mooring update

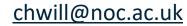


Glider 1	CTD
	TKE dissipation rate
	(turbulence)
	Oxygen
Glider 2	
	CTD
	Chl-a fluorescence, CDOM
	OBS
	PAR

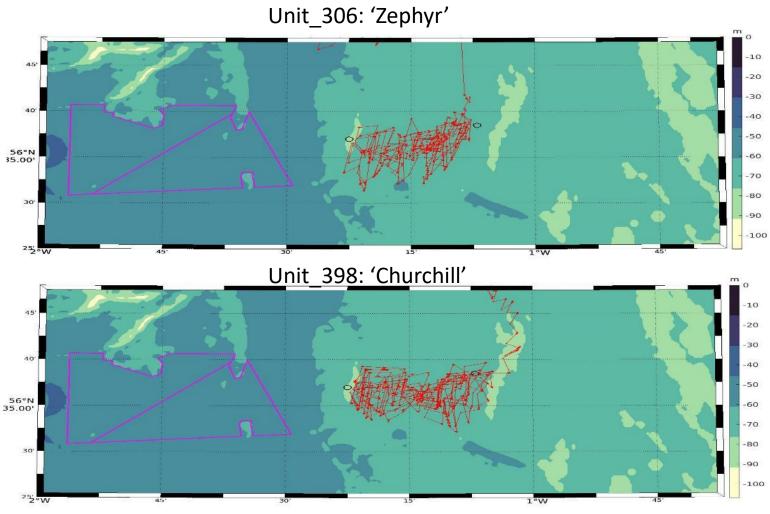




Charlotte Williams, NOC

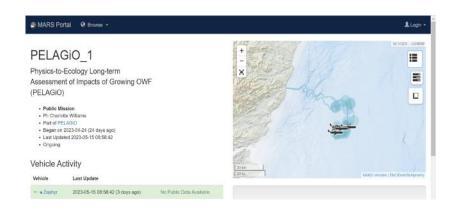


## **Glider missions**



- Both gliders flying reasonably well
- RT data being sent back lower resolution than we started with (now 3 dBar vertical and 1 profile every 3 hrs)
- RT also being sent to Met Office.

#### https://mars.noc.ac.uk/missions/pelagio-1

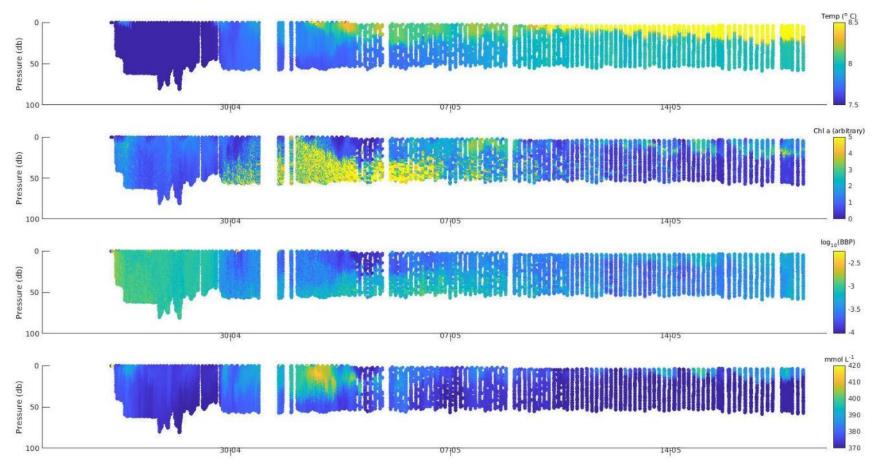




Charlotte Williams, NOC

#### chwill@noc.ac.uk

## Data: unit\_306 Zephyr (Microrider glider)



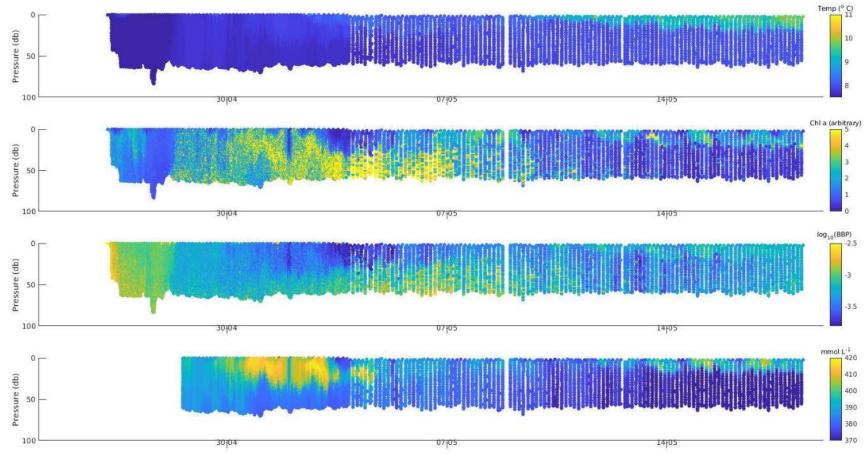
- Potential short-lived bloom at onset of stratification, indicated by enhanced fluorescence and oxygen.
- High backscattering in BML (log scale) indicates lots of 'stuff' in BML (spring tides 5<sup>th</sup> May combined with winds). Also shown in CTDs at onset of PELAgIO cruise.



#### chwill@noc.ac.uk



## **Data: Churchill**



- Potential bloom at onset of stratification, indicated by enhanced fluorescence and oxygen. SCM evident from this glider.
- High backscattering in BML (log scale) indicates lots of 'stuff' in BML (spring tides 5<sup>th</sup> May combined with winds).

Charlotte Williams, NOC





## ECOWind PELAgIO Physics-to-Ecosystem Level Assessment of Impacts of Offshore Wind Farms





## Discussion on fieldwork risks and opportunities

Led by Chair



## **Q&A and DISCUSSION**

12:10 - 12:20





Offshore Wind Evidence + Change Programme

## Thanks and close

Olivia Thomas Head of Marine Planning, The Crown Estate