

LAND TITLE CERTIFICATE

S				
LINC				TITLE NUMBER
0023 725 204	4;6;55;24	; NW		172 134 422
LEGAL DESCRIPT	ION			
MERIDIAN 4 RANG	GE 6 TOWNSH	IP 55		
OUARTER NORTH V	WE ST			
~	-	(160 ACRES) MORE	OR LESS	
		HECTARES (1.03 A		SS
AS SHOWN ON ROA	AD PLAN 842	0122		
EXCEPTING THERE	EOUT ALL MI	NES AND MINERALS		
ESTATE: FEE SIN	MPLE			
MUNICIPALITY: (ירידע אייאנורי	FOMTLION DIVED		
MONICIPALITI. (COONII OF V	ERMITION KIVER		
REFERENCE NUMB	ER: 922 317	050 +1		
		EGISTERED OWNER(S)		
		DOCUMENT TYPE		CONSIDERATION
172 134 422	31/05/2017	AFFIDAVIT OF SURVIVING JOINT TENANT		
OWNERS				
HELEN S SRIBNEY	v			
OF 6 ARBOUR PO				
SPRUCE GROVE				
ALBERTA T7X 0Y3	3			
(DATA UPDA	ATED BY: CH	ANGE OF ADDRESS 22	22210158)	
	ENC	CUMBRANCES, LIENS	& INTERESTS	
REGISTRATION NUMBER DA	ATE (D/M/Y)	PARTICULAR	5	
802 268 681		CAVEAT CAVEATOR - CANADIA	AN NATURAL RESOU	RCES LIMITED.
		BOX 6926, STN D		
		CALGARY		

_____ ENCUMBRANCES, LIENS & INTERESTS PAGE 2 # 172 134 422 REGISTRATION NUMBER DATE (D/M/Y) PARTICULARS ALBERTA T2P2G1 (DATA UPDATED BY: TRANSFER OF CAVEAT 952113706) (DATA UPDATED BY: CHANGE OF NAME 072597236) 832 090 962 20/04/1983 CAVEAT **RE : SURFACE LEASE** CAVEATOR - CANADIAN NATURAL RESOURCES LIMITED. BOX 6926, STN D CALGARY ALBERTA T2P2G1 AGENT - DOUG REYNOLDS "AS TO LSD 12A" (DATA UPDATED BY: TRANSFER OF CAVEAT 952112916) (DATA UPDATED BY: CHANGE OF NAME 072597239) 832 090 963 20/04/1983 CAVEAT **RE : SURFACE LEASE** CAVEATOR - CANADIAN NATURAL RESOURCES LIMITED. BOX 6926, STN D CALGARY ALBERTA T2P2G1 AGENT - DOUG REYNOLDS "AS TO LSD 14A" (DATA UPDATED BY: TRANSFER OF CAVEAT 952112916) (DATA UPDATED BY: CHANGE OF NAME 072597239) 832 117 259 18/05/1983 CAVEAT **RE : SURFACE LEASE** CAVEATOR - CANADIAN NATURAL RESOURCES LIMITED. BOX 6926, STN D CALGARY ALBERTA T2P2G1 AGENT - DOUG REYNOLDS (DATA UPDATED BY: TRANSFER OF CAVEAT 952112916) (DATA UPDATED BY: CHANGE OF NAME 072597239) 832 162 905 07/07/1983 CAVEAT **RE : SURFACE LEASE** CAVEATOR - ELAN ENERGY INC. 4100, 150-6 AVE SW CALGARY ALBERTA T2P3Y7 (DATA UPDATED BY: TRANSFER OF CAVEAT 952107767)

(CONTINUED)

_____ ENCUMBRANCES, LIENS & INTERESTS PAGE 3 # 172 134 422 REGISTRATION NUMBER DATE (D/M/Y) PARTICULARS _____ 832 171 583 18/07/1983 CAVEAT **RE : SURFACE LEASE** CAVEATOR - DOME PETROLEUM LIMITED. C/O 3300 THE DOME TOWER, 333-7 AVE.S.W., CALGARY ALBERTA T2P2H8 832 171 587 18/07/1983 CAVEAT **RE : SURFACE LEASE** CAVEATOR - ELAN ENERGY INC. 4100, 150-6 AVE SW CALGARY ALBERTA T2P3Y7 (DATA UPDATED BY: TRANSFER OF CAVEAT 952107767) 832 171 591 18/07/1983 CAVEAT **RE : SURFACE LEASE** CAVEATOR - ELAN ENERGY INC. 4100, 150-6 AVE SW CALGARY ALBERTA T2P3Y7 (DATA UPDATED BY: TRANSFER OF CAVEAT 952107768) 832 171 595 18/07/1983 CAVEAT **RE : SURFACE LEASE** CAVEATOR - ELAN ENERGY INC. 4100, 150-6 AVE SW CALGARY ALBERTA T2P3Y7 (DATA UPDATED BY: TRANSFER OF CAVEAT 952107768) 832 176 826 22/07/1983 CAVEAT **RE : SURFACE LEASE** CAVEATOR - ELAN ENERGY INC. 4100, 150-6 AVE SW CALGARY ALBERTA T2P3Y7 (DATA UPDATED BY: TRANSFER OF CAVEAT 952107767) 832 176 830 22/07/1983 CAVEAT **RE : SURFACE LEASE** CAVEATOR - ELAN ENERGY INC. 4100, 150-6 AVE SW CALGARY ALBERTA T2P3Y7 (DATA UPDATED BY: TRANSFER OF CAVEAT

(CONTINUED)

_____ ENCUMBRANCES, LIENS & INTERESTS PAGE 4 # 172 134 422 REGISTRATION NUMBER DATE (D/M/Y) PARTICULARS _____ 952107741) 832 177 462 25/07/1983 CAVEAT **RE : SURFACE LEASE** CAVEATOR - ELAN ENERGY INC. 4100, 150-6 AVE SW CALGARY ALBERTA T2P3Y7 (DATA UPDATED BY: TRANSFER OF CAVEAT 952107768) 832 177 466 25/07/1983 CAVEAT **RE : SURFACE LEASE** CAVEATOR - ELAN ENERGY INC. 4100, 150-6 AVE SW CALGARY ALBERTA T2P3Y7 (DATA UPDATED BY: TRANSFER OF CAVEAT 952107768) 832 177 470 25/07/1983 CAVEAT **RE : SURFACE LEASE** CAVEATOR - ELAN ENERGY INC. 4100, 150-6 AVE SW CALGARY ALBERTA T2P3Y7 (DATA UPDATED BY: TRANSFER OF CAVEAT 952107768) 832 179 782 27/07/1983 CAVEAT **RE : SURFACE LEASE** CAVEATOR - ELAN ENERGY INC. 4100, 150-6 AVE SW CALGARY ALBERTA T2P3Y7 (DATA UPDATED BY: TRANSFER OF CAVEAT 952107768) 832 179 786 27/07/1983 CAVEAT **RE : SURFACE LEASE** CAVEATOR - ELAN ENERGY INC. 4100, 150-6 AVE SW CALGARY ALBERTA T2P3Y7 (DATA UPDATED BY: TRANSFER OF CAVEAT 952107741) 832 181 878 28/07/1983 CAVEAT RE : LEASE

_____ ENCUMBRANCES, LIENS & INTERESTS PAGE 5 # 172 134 422 REGISTRATION NUMBER DATE (D/M/Y) PARTICULARS CAVEATOR - ELAN ENERGY INC. 4100, 150-6 AVE SW CALGARY ALBERTA T2P3Y7 (DATA UPDATED BY: TRANSFER OF CAVEAT 952107768) 842 097 354 03/05/1984 UTILITY RIGHT OF WAY GRANTEE - THE COUNTY OF VERMILION RIVER NO. 24. 852 100 750 21/05/1985 CAVEAT **RE : SURFACE LEASE** CAVEATOR - ELAN ENERGY INC. 4100, 150-6 AVE SW CALGARY ALBERTA T2P3Y7 (DATA UPDATED BY: TRANSFER OF CAVEAT 952107707) 852 190 778 06/09/1985 CAVEAT **RE : EASEMENT** CAVEATOR - CENOVUS ENERGY INC. PO BOX 766, 225-6 AVENUE SW CALGARY ALBERTA T2P0M5 AGENT - GORDON R TETZ (DATA UPDATED BY: CHANGE OF NAME 222119732) 852 211 279 30/09/1985 CAVEAT **RE : EASEMENT** CAVEATOR - ELAN ENERGY INC. 4100, 150-6 AVE SW CALGARY ALBERTA T2P3Y7 (DATA UPDATED BY: TRANSFER OF CAVEAT 952109217) TOTAL INSTRUMENTS: 021 _____ PENDING REGISTRATION QUEUE DRR RECEIVED NUMBER DATE (D/M/Y) SUBMITTER LAND ID ______ ____. _____ F0091TF 22/07/2024 BRIAN SRIBNEY 403-740-6579 0023 725 204 001 TRANSFER OF LAND TOTAL PENDING REGISTRATIONS: 001 (CONTINUED)

DISCLAIMER: THE DOCUMENT INFORMATION REFLECTED IN THE PENDING REGISTRATION QUEUE HAS NOT BEEN VERIFIED BY LAND TITLES AND MAY BE SUBJECT TO CHANGE UPON REVIEW AND REGISTRATION.

THE REGISTRAR OF TITLES CERTIFIES THIS TO BE AN ACCURATE REPRODUCTION OF THE CERTIFICATE OF TITLE REPRESENTED HEREIN THIS 6 DAY OF AUGUST, 2024 AT 07:56 A.M.

ORDER NUMBER: 51255671

CUSTOMER FILE NUMBER: CLHBID/wf



END OF CERTIFICATE

THIS ELECTRONICALLY TRANSMITTED LAND TITLES PRODUCT IS INTENDED FOR THE SOLE USE OF THE ORIGINAL PURCHASER, AND NONE OTHER, SUBJECT TO WHAT IS SET OUT IN THE PARAGRAPH BELOW.

THE ABOVE PROVISIONS DO NOT PROHIBIT THE ORIGINAL PURCHASER FROM INCLUDING THIS UNMODIFIED PRODUCT IN ANY REPORT, OPINION, APPRAISAL OR OTHER ADVICE PREPARED BY THE ORIGINAL PURCHASER AS PART OF THE ORIGINAL PURCHASER APPLYING PROFESSIONAL, CONSULTING OR TECHNICAL EXPERTISE FOR THE BENEFIT OF CLIENT(S).

IMAGE OF DOCUMENT REGISTERED AS:

802268681

ORDER NUMBER: 51374664

ADVISORY

This electronic image is a reproduction of the original document registered at the Land Titles Office. Please compare the registration number on this coversheet with that on the attached document to ensure that you have received the correct document. Note that Land Titles Staff are not permitted to interpret the contents of this document.

AFFIDAVIT OF WITNESS

CANADA, PROVINCE OF ALBERTA TO WIT:	, <u>James D. Taylor</u> of <u>Calgary</u>	of the City
	Landman	n) , make oath and say:
	(Occupation	ŋ
1. THAT I am agent for the	e above-named Caveator.	
 THAT I believe that the filed for the pupose of d 	aid Caveator has a good and valid claim upo elaying or embarrassing any person interest	on the said lands and I say that this Caveal is not being ed in or proposing to deal therewith.
SWORN before me at th	e City of y	
Calgary	in the Province	0 1
of <u>Alberta</u>	, this {th}	Tuester
day of <u>Novembe</u>	r , A.D. 19 80	James D. Taylor
Vie d	r , a.d. 19 80) , <u>P. Elaine kvill</u>	

L'D FORBIDDING REGISTRATION

R

DOME PETROLEUM LIMITED, P.o. Box 200, CALGARY, Alberta. T2P 248

A NERATIVE Province of Alberta

) he

1. 1.

DATED 302288601.A.D. 19

10, P - 91

nege.

File No. 1A 66213.

CAVEAT FORBIDDING REGISTRATION

NORTH TO THE REGISTRAR OF THE. ALBERTA LAND REGISTRATION DISTRICT

a certain Agreement dated this 29 day of _____October__ . A.D. 19.80.

being A Surface Lease Agreement for a period of twenty-five (25) years and renewable for further periods of twenty-five (25) years containing 1.29 ha. more or less for a well site and access road between STEVE SRIBNEY

and the Caveator.

The lands affected by the said agreement are situated in the Province of Alberta and are described as follows:

The North-West Quarter (NN 1/4) of Section Twenty-Four (24), Township Fifty-Five (55), Range Six (6), West of the Fourth Meridian (W4M) as described and contained in Certificate of Title No. 163-M-125

EXCEPTING THEREOUT ALL MINES AND MINERALS

163-M-125 boing the lands described in Contitiente of Title No. .

, manding in the register in the mmo of

STEVE SRIBNEY nliceling the solid estate or interest, unless the instrument or certificate of killo, as the case may be, is expressed to be subject to its claim.

IT APPOINTE 3300 The Dome Tower, 333 - 7th Avenue, S.W., Calgary, Alberte T2P 2H8, native place at which notices and precederings rotating herate may be served.

PATED 1118 4 day of November A.D. 10.80.

1.11 . . .

DOME PETROLEUM LIMITED Agent

Jamos D. Taylor

IMAGE OF DOCUMENT REGISTERED AS:

832090962

ORDER NUMBER: 51374664

ADVISORY

This electronic image is a reproduction of the original document registered at the Land Titles Office. Please compare the registration number on this coversheet with that on the attached document to ensure that you have received the correct document. Note that Land Titles Staff are not permitted to interpret the contents of this document.

AFFIDAVIT OF AGENT

CANADA, PROVINCE OF ALBERTA TO WIT;	Trevor W. Reidy	of the City
	of <u>Calgary</u>	in the Province of Alberta
	Landman (Optionation)	

1. THAT I am agent for the above-named Caveater.

 THAT I believe that the seld Caveater has a good and valid ctaim upon the said lands and I say that this Caveat is not being filed for the puppes of delaying or embarrassing any person interested in or proposing to deat therewith.

City SWORN before me at the ol Calgary in the Province 1. Kuà Alberta 15th UNA ol this D. 1983. Trevor W. Reidy, Landman Apr.i.) day of 9 Klubaum 7 male MAX WANXX COMMISSIONER FOR OTHS in and for the Prevince of A behar DONNA M. KLEEBAUM My Commission Expires July 2, 19.54 /h ALMON

165 A.120 . A.D. 19320 90562

 $\mathcal{M}(\mathcal{D})$, ε

ارتبت خدي

DATED

S2047. --1

en de la composition de la com

CAVEAT FORBIDDING REGISTRATION 1

821 10 00

CAVEAT FORBIDDING REGISTRATION

TO THE RE	GISTRAR OF THE	NORTH	ALBERTA LAND REGISTRATION DISTRICT
TAKE NOTICI head office at	E thai	ETROLEUM LIMITED I Alberta, claima an estate or late	a body corporate laying its rest in and to the understanding data by virtue of
a cortain Agro	omont dated this <u>5th</u> day of _	OCTOBER	A.D. 19 8] .
being A	for further periods more or less, grant a wellsite, access a	of Twenty-Five (25) ing the Caveator the	Twenty-Five (25) years and renewable years, containing 3.12 ac./1.263 ha, right to utilize the leased area for ses and uses as are necessary or useful tions thereon.
Derivedi	STEVE SRIBNEY		
and the Cave The lands affe	tior. cled by the said agreement are altur	ated in the Province of Alberta an	d are described as follows;
	As to LSO 12A in the	e North-West Quarter	(NW 1/4) of Section Twenty-Four (24)
	Township Fifty-Five	(55) Range Six (6),	West of the Fourth Meridian (WAM),
	in the Province of A	ilberta, as more fuli	ly described and contained in

Certificate of Title No. 163-M-125,

1000

٩,١

2

9

30.5

EXCEPTING THEREOUT ALL MINES AND MINERALS.

being the lands described in Contificate of Title No.

163-M-125

STEVE SRIBNET

IT APPOINTS 3300 The Domo Tower, 333 - 7th Avenue, S.W., Colgary, Alberia TSP 210, as the place at which nerices and p relating hereto may be served.

DATED this 15thiay of April AD. 10.83

Juno 6/ Ker Agoni Trovor V. Roldy, Landmoh Keit

standing in the register in the Par

ne ní

IMAGE OF DOCUMENT REGISTERED AS:

832090963

ORDER NUMBER: 51374664

ADVISORY

This electronic image is a reproduction of the original document registered at the Land Titles Office. Please compare the registration number on this coversheet with that on the attached document to ensure that you have received the correct document. Note that Land Titles Staff are not permitted to interpret the contents of this document.

AFFIDAVIT OF AGENT

 $\sum_{k=1}^{n} \frac{\left(\left(\frac{1}{2} - \frac{1}{2} \right)^k + \left(\frac{1}{2} - \frac{1}{2} \right)^k \right)}{\left(\left(\frac{1}{2} + \frac{1}{2} \right)^k + \left(\frac{1}{2} - \frac{1}{2} \right)^k \right)} \right) = 0$

 part

29

an An An An An An An An

And a second sec

and the

Section.

1. Sector Science Active Characterization of the SCIENCE Science Active Acti

naturação de las Sectores de las

1.179 C. 1.101 2.179 C. 1.101 2.171 C. 101

......

•

į

- 74

TO WIT:		, in the Province of <u>Alberta</u> , make calls and say:
Ned for the puppes of def SWORN before me at the Calgary ofA day ofApril day ofApril	Id Caveator has a good and valid claim upor aying or embarrassing any person interestor	the said lands and i say that this Caveal is not being i in or proposing to deal therewith. <u>Summer Kercey</u> Trevor W. Reidy, Landman
÷	VEAT VEAT REGISTRATION	
	2/3 FORBIDDING	

la di Galeria di Dana Romania di Dana Romania

.

an des e

1A 66737

File No.,

821

CAVEAT FORBIDDING REGISTRATION

to the regi	STRAR OF THE	NORTH	ALBERTA LAND REGISTRATION DISTRICT	
TAKE NOTICE II	nat	IE PETROLEUM LIMITEI borta, claims an estato or intere	D , a body corporato having its st in and to the undermentioned lands by virtue of	
a certain Agreen	nent dated this <u>5th</u> day of	OCTOBER	A.D. 19. <u>81</u> ,	
aing A	for further periods of more or less, granting	twenty-five (25) j the Caveator the i d and other purpose	twenty-five (25) years and renewable years, containing 3.12 ac./1.263 ha. right to utilize the leased area for es and uses as are necessary or usefu ions thereon	
eiween	STEVE SRIBNEY	ourcutor s operation		
ind the Cavealo	r.			

The lands affected by the said agreement are situated in the Province of Alberta and are described as follows:

As to LSD 14A in the North-West Quarter (NW 1/4) of Section Twenty-Four (24) Township Fifty-Five (55), Range Six (6), West of the Fourth Meridian (W4M) in the Province of Alberta, as more fully described and contained in

Certificate of Title No. 163-M-125.

EXCEPTING THEREOUT ALL MINES AND MINERALS.

163-M-125 being the lands described in Certificate of Title No.

standing in the register in the name of

STEVE SRIBNEY and it lorbids the registration of any person as Transferee or owner of, or of any instrument affecting the said estate or inforest, unless the instrument or certificate of title, as the case may be, is expressed to be subject to its claim.

IT APPOINTS 3300 The Dome Tower, 333 - 7th Avenue, B.W., Celgary, Alberta T2P 2H8, as the place at which notices and proceedings relating bareto may be served.

DATED INIA 15t Boy of APRIL AD. 10 83

Jullon Land Agent Trevor II. Reidy, Landman

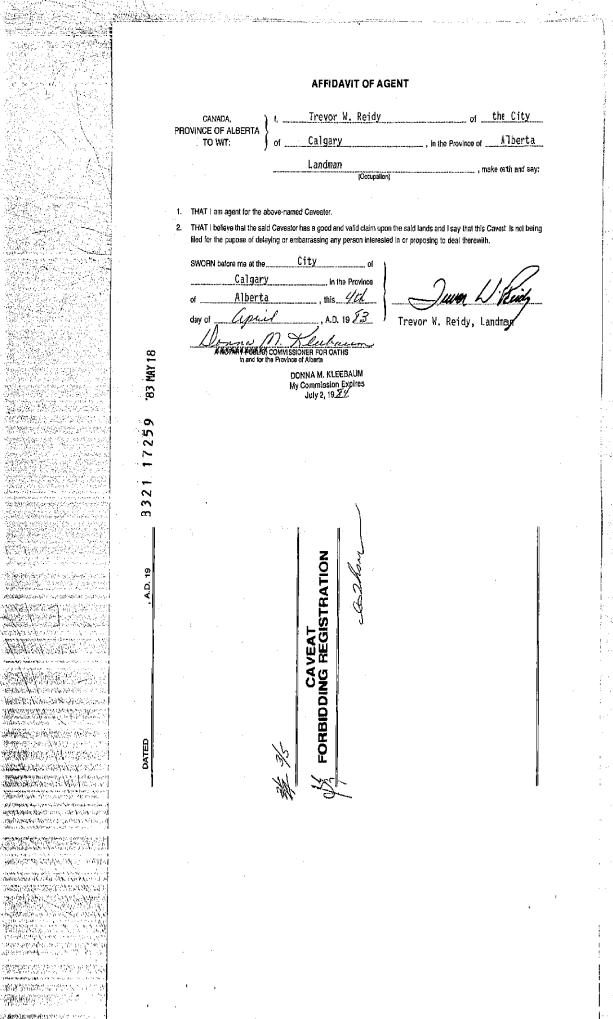
IMAGE OF DOCUMENT REGISTERED AS:

832117259

ORDER NUMBER: 51374664

ADVISORY

This electronic image is a reproduction of the original document registered at the Land Titles Office. Please compare the registration number on this coversheet with that on the attached document to ensure that you have received the correct document. Note that Land Titles Staff are not permitted to interpret the contents of this document.



්නු

'n,

W. . .

也就是靠的的社会。

		_
	821 BOG	
	File No. 1A 66735	
	CAVEAT FORBIDDING REGISTRATION	
	TO THE REGISTRAR OF THE NORTH ALBERTA LAND REGISTRATION DISTRICT	
	TAKE NOTICE that	
	a certain Agreement dated this <u>5th</u> day of <u>OCTOBER</u> A.D. 19 81.	1
	Surface Lease Agreement for a period of twenty-five (25) years and renewable for further periods of twenty-five (25) years, containing 2.24 ac./ 0.908 ha. more or less, granting the Caveator the right to utilize the leased area for a wellsite, access road and other purposes and uses as are necessary or useful in connection	
	with the Caveator's operations thereon. STEVE SRIBNEY	- 15.14 -
	and the Caveator.	2-1-1-1-1-1-1-1-1-1-1-1-1-1-1-1-1-1-1-1
	The lands affected by the said agreement are altuated in the Province of Alberta and are described as follows:	
	The North-West Quarter (NW 1/4) of Section Twenty-Four (24), Township	
	· Fifty-Five (55) Range Six (6), West of the Fourth Meridian (W4M), in the	
	Province of Alberta, as more fully described and contained in Certificate	
	of Title No. 163-M-125.	
n in the second s		
	EXCEPTING THEREOUT ALL MINES AND MINERALS.	
reneration and the second s		
na ana ana ana ana ana ana ana ana ana		
		4
		a An An
and the second second second		
n an		in In Sectional I
an a		
annen handen af ferste ander einer einen einen sonen einen sonen einen sonen einen sonen einen sonen einen sone Generalischen Berlehen annen einen einen einen einen einen einen einen einen sonen einen einen sonen einen sonen	being the lands described in Certificate of Title No163-M-125 , standing in the register in the name of	
	STEVE SRIBNEY and it forbids the registration of any porson as Transfarce or owner of, or of any Instrument affecting the solid estinate or interest, unless the instrument or cordificate of like, as the case may be, is expressed to be subject to its claim.	1
n bere den en andere en	IT APPOINTS 9300 The Dome Tower, 933 - 7th Avenue, S.W., Calgary, Alberta T2P 2119, as the place at which notices and proceedings relating hereic may be served.	
	DATED this Htt day of Applied AD. 1023	

41 L P

e en S

1,000

 $^{1}h \sim 1.2$

n oli dell'Internationale della constante della

n ar svi Na 17 de s Na 17 de s

4.5

And arrest

Junar W. Wein

Trevor W. Reidy, Landmap

IMAGE OF DOCUMENT REGISTERED AS:

832162905

ORDER NUMBER: 51374664

ADVISORY

This electronic image is a reproduction of the original document registered at the Land Titles Office. Please compare the registration number on this coversheet with that on the attached document to ensure that you have received the correct document. Note that Land Titles Staff are not permitted to interpret the contents of this document.

AFFIDAVIT OF AGENT

CANADA	Trevor W. Reidy	_{el} the City
PROVINCE OF ALBERTA	r Calgary	almethsamed Alberta
	Landman	an an an Albert Albert

(Occasilion)

 $\alpha_{\rm INP} \left((\theta_{\rm I}) ($

1 HAT I am agent for the above-named Caveator

ţ

n T

A.D. 19

DATED

2 THAT I believe that the said Calculation has a good and safet allow open the said transferred taket the Calculation of the say find the Use and the same time taket of the same find the propose of delaying or encourability person independent or encourses to develop the same taket.

SWORN before me at the City .7 June W. Reidy, Landmary jet the Provace Calgary 4th Alberta , this 0! A.D. 19 83 July day of A.D. 19 83 J A.D. 19 83 J ACCOMMENDAL COMMENSIONER FUR CATHS in and for the Province of Aberts DONNA M. KLEEBAL M My Commusion Expires July 2, 19 29



File file 1A 80850

821 60 03

CAVEAT FORBIDDING REGISTRATION (LSD 118)

to the	REGISTRAR OF THE	NORTH	ALBERTA LAND REGISTRATION DISTRICT
	ICE thatDOH at the City of Calgary, in the Province	E PETROLEUN LIMITED of Atberta, claims arrestute of info	. A body corporate Taxing its reshin and to the undermentened fands by virtice of
a cortain Ag	preement dated this 8th day of	JUNE	and an of more th
	Surface Lease Approprie	4 F	AD 19 83
being A	VI ICAN, UCANTING the	Council 1	AD 19 83 Renty-five (25) years and renewable for containing 2.50 ac. / 1.053 ha. wore o utilize the leased area for a wellsite 3 63 dr Processary or work of a wellsite
Detween	connection with the Ca	her purposes and use Veator's operations	o utilize the leased area for a wellsite s as are necessary or useful in
	STEVE SRIBNEY	a operations	ulereon,
and the Cavi	Ballor,		
-			

The lands allocted by the said agreement are situated in the Province of Alberta and are descreted as teleows

The North-West Quarter (NM 1/4) (LSD 118) of Section Iwenty-Four (24), Township Fifty-Five (55), Range Six (5), West of the Fourth Meridian (W4M), in the Province of Alberta, as more fully described and contained in Certificate of Title No. 153-M-125.

EXCEPTING THEREOUT ALL HINES AND MINERALS.

being the lands described in Certificate of Title No. 153-8-125

, standing in the register in the name of

. e.

Steve Sribney and it folds the registration of any person as Transferee or owner of, or of any instrument affecting the said estate or interest, unless the instrument or certificate of Life, as the case may be, is expressed to be subject to its claim

IT APPOINTS 3300 The Dome Towar, 333 - 7th Avenue, S.W., Calgary, Alberta T27/2H8, as the place at which reduces and proceedings

DATED this 4th day of July AD 10 83

June Which

Trevor W. Reidy, Landman

IMAGE OF DOCUMENT REGISTERED AS:

832171583

ORDER NUMBER: 51374664

ADVISORY

This electronic image is a reproduction of the original document registered at the Land Titles Office. Please compare the registration number on this coversheet with that on the attached document to ensure that you have received the correct document. Note that Land Titles Staff are not permitted to interpret the contents of this document.

AFFIDAVIT OF AGENT




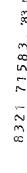
1. THAT J am agent for the above-named Cavealor.

 THAT I believe that the said Caveator has a good and valid claim upon the said lands and I say that this Caveat is not being field for the pupose of delaying or embarrassing any porson interested in or proposing to deal therewith.

City SWORN before me at the ... oí Calgary in the Province IIIA Alberta 4th Trevor W. Reidy, Landmag A.D. 19 83 July day of ANY ACCOMMISSIONER FOR OATHS In and for the Province of Alberta baum DONNA M. KLEEBAUM

My Commission Expires July 2, 19 EX





restandaju

a factoria para terretaria de la construcción de la construcción de la construcción de la construcción de la co Construcción de la construcción de

(SARLA) ARTING ARTING ARTING MATRIAN

Sec. Co.

وفين المت

......

AMAMAANSA SAANA TAANAANSA SAANA

A State State State

Ż

nagi ya wa kata ji ma

1A 80862

File No.

821 80-03

CAVEAT FORBIDDING REGISTRATION (LSD 11DX)

TAKE NO	TICE Inat a body corporate having its
head ollic	TICE Ihat UUML PLIKULEUM LIMITED , a body corporate having its e at the City of Calgary, in the Province of Alberta, claims an estate or interest in and to the undermentioned lands by virtue of
a certain /	Agreement dated thisAD, 19_83.
	Surface Lease Agreement for a period of twenty-five (25) years and nonsupli-
being A	or less, granting the Caveator the right to utilize the leased area for a we and access road and other purposes and uses as are necessary or useful in
between	connection with the Caveator's operations thereon.
and the Ca	avealer.
The lands	alfected by the said agreement are situated in the Province of Alberta and are described as follows;
	The North-West Quarter (NW 1/4) (LSD 11DX) of Section twenty-Four (24),
	Township Fifty-Five (55), Range Six (6), Hest of the Fourth Meridian (M4M),
	in the Province of Alberta, as more fully described and contained in
	Certificate of Title No. 163-14-125.
sing the land	is described in Certificate of Title No
	teve_Shibney
	3300 The Dome Tower, 333 - 7th Avenue, S.W., Galgary, Alberta T2P 2H8, as the place of which notices and proceedings may be served.

DATED this 4th day of July A.D. 19.83

<

-4

da les all the fingle of the part of the second a de la construcción de la constru Construcción de la construcción de l

બાળી, ભારતમાં ખેતનું તેવું والمراجع والمراجع والمراجع والمراجع د الماد و بر و و من به المالية المراجع المراجع. و هو يكون المراجع المارية المراجع المراج his all is and ina ana mangana pangana ka 1. S. 1. S. 1.

化二氯化物 网络马赫马
$$\begin{split} & h_{0} f_{0} = (\partial_{t} h_{0} f_{0}) + (\partial_{t} h_{0} f_{0}) + (\partial_{t} h_{0} f_{0} f_{0}) \\ & f = (\partial_{t} h_{0} f_{0}) + (\partial_{t} h_{0} f_{0}) + (\partial_{t} h_{0} f_{0}) \\ & f = (\partial_{t} h_{0} f_{0}) + (\partial_{t} h_{0} f_{0}) + (\partial_{t} h_{0} f_{0}) \\ & f = (\partial_{t} h_{0} f_{0}) + (\partial_{t} h_{0} f_{0}) + (\partial_{t} h_{0} f_{0}) \\ & f = (\partial_{t} h_{0} f_{0}) + (\partial_{t} h_{0} f_{0}) + (\partial_{t} h_{0} f_{0}) \\ & f = (\partial_{t} h_{0} f_{0}) + (\partial_{t} h_{0} f_{0}) + (\partial_{t} h_{0} f_{0}) \\ & f = (\partial_{t} h_{0} f_{0}) + (\partial_{t} h_{0} f_{0}) + (\partial_{t} h_{0} f_{0}) \\ & f = (\partial_{t} h_{0} f_{0}) + (\partial_{t} h_{0} f_{0}) + (\partial_{t} h_{0} f_{0}) \\ & f = (\partial_{t} h_{0} f_{0}) + (\partial_{t} h_{0} f_{0}) + (\partial_{t} h_{0} f_{0}) + (\partial_{t} h_{0} f_{0}) \\ & f = (\partial_{t} h_{0} f_{0}) + (\partial_{t} h_{0} f_{0}) + (\partial_{t} h_{0} f_{0}) + (\partial_{t} h_{0} f_{0}) \\ & f = (\partial_{t} h_{0} f_{0}) + (\partial_{t} h_{0} f_{0}) \\ & f = (\partial_{t} h_{0} f_{0}) + (\partial_{t} h_{0} f_{0}$$

> , э 14

> > $\mathcal{R}_{i} \rightarrow \mathcal{L}_{i}$

 $\alpha_{i} q r^{2} \gamma$

300-15

Julian LI Kild

Trevor W. Reidy, Landmay

IMAGE OF DOCUMENT REGISTERED AS:

832171587

ORDER NUMBER: 51374664

ADVISORY

This electronic image is a reproduction of the original document registered at the Land Titles Office. Please compare the registration number on this coversheet with that on the attached document to ensure that you have received the correct document. Note that Land Titles Staff are not permitted to interpret the contents of this document.

AFFIDAVIT OF AGENT



1. THAT I am agent for the above-named Caveator.

THAT I believe that the said Caveator has a good and valid claim upon the said lands and I say that this Caveat is not being 2. filed for the pupose of delaying or embarrassing any person interested in or proposing to deal therewilh.

SWORN before me at the City of Calgary in the Province Alberta 4th this οľ <u>J</u>uly A.D. 19 83 day of ANAMAXX AND COMMISSIONER FOR CATHS In and for the Province of Alberta in

DONNA M. KLEEBAUM My Commission Expires July 2, 19

Trevor W. Reidy, Landgan

CAVEAT FORBIDDING REGISTRATION al.

JUL 18

8 ģ

~

 \sim 30

DATED

d

4

1984

(2i)

含化氟合金 化分子

49.NE2

San Bhan ann an An Airtean A Martin Constant of the South Marine Starter Start

 $\langle \phi^{*}(x), \phi^{*}(y) \rangle \leq \delta \langle \phi^{*}(y) \rangle \leq \delta \langle$ ar the second second **运动的出来。他将来的**学校的工作。 anna an a' an an Anna a

المراجع محمد المراجع ال e na se og se se senere en er Steller i Nytstelle og Senere forstelle The The Control of Control (1998)
 The Control of Control (1998)
 The Control of Control (1998)

1.2 and the second second

1.72.

e.E

ALBERTA LAND REGISTRATION DISTRICT

821

DOME PETROLEUM LIMITED. , a body corporate having its TAKE NOTICE that . head office at the City of Calgary, in the Province of Alberta, claims an estate or interest in and to the undermentioned lends by virtue of JUNE ... A.D. 19 ...83 . a certain Agreement dated this _____8th_ day of ____ Surface Lease Agreement for a period of twenty-five (25) years and renewable for further periods of twenty-five (25) years, containing 2.41 ac. / 0.977 ha. more or less, granting the Caveator the right to utilize the leased area for a wellsite being A and access road and other purposes and uses as are necessary or useful in connection with the Caveator's operations thereon. belween STEVE SRIBNEY and the Caveator. The lands alfected by the said agreement are situated in the Province of Alberta and are described as follows:

NORTH

TO THE REGISTRAR OF THE.

The North-West Quarter (NW 1/4) (LSD 11CXI) of Section Twenty-Four (24), Township Fifty-Five (55), Range Six (5), West of the Fourth Meridian (W4M) in the Province of Alberta, as more fully described and contained in Certificate of Title No. 163-M-125.

EXCEPTING THEREOUT ALL MINES AND MINERALS.

being the lands described in Certificate of Little No.

e. 99

مربع المراجع ا المراجع المراجع

 $\{ (1, t_{i_1}^{\rm art}), (2, t_{i_2}) \}$

ll og et sylverigt i delet sille der se syng Statistikken er statistikken som er som er Natistikken er statistikken er som er som er som er som er som er som 153-9-125

 a state is the constant of the same of a state of the state of the same of the state of the state of the same of the state of the state

Steve Sribney and II lobids the registration of any person as Transforce or owner of, or of any instrument affecting the sold estate or interest, unless the instrument or contribute of title, as the case may be, is expressed to be subject to its claim.

IT APPOINTS 3300 The Dome Tower, 333 - 7th Avonuo, S.W., Calgary, Alborta T2P 2H8, as the place of which notices and proceedings relating hardio may be served.

DATED this 4th day of July A.D. 10.83.

Junor Whid, Agant

Trevor W. Reidy, Langman

IMAGE OF DOCUMENT REGISTERED AS:


832171591

ORDER NUMBER: 51374664

ADVISORY

This electronic image is a reproduction of the original document registered at the Land Titles Office. Please compare the registration number on this coversheet with that on the attached document to ensure that you have received the correct document. Note that Land Titles Staff are not permitted to interpret the contents of this document.

AFFIDAVIT OF AGENT



ng san san Langun san 10000 \sim \mathcal{L}^{1} iΫ.

ng dipinang panan Magang pangang pang

di.

÷. 1

1.25 18.23 Ni Salah a

والاسترادي والمرجوا a ala na sar a harar a harre i san a' Generalis de la compañía de la comp 15 11

والمجاج والجريم والمح lann Star Star The User ya

645

NET SHE WY COMPANY SHOWS

alde zalzenski berek hat er filment

10

191,001 1921-00 and the second Standing and the stand of the stand ang bergan senser ang bergan ang bergan Manganasan penghapan sa bergan ang berga element off Domast Alexandre

and states and an

en por	200	•	11	1	:	İ.
2				$(0,1) \geq 0$	Π.	1

821 abos File No.... 1A 80854 (LSD 12DX) CAVEAT FORBIDDING REGISTRAT NORTH ALBERTA LAND REGISTRATION DISTRICT TO THE REGISTRAR OF THE A.D. 19 83 . JUNE a certain Agreement dated this 8th day of Surface Lease Agreement for a period of twenty-five (25) years and renewable for further periods of twenty-five (25) years, containing 2.41 ac. / 0.977 ha. more or less, granting the Caveator the right to utilize the leased area for a wellsite and access road and other purposes and uses as are necessary or useful in connection with the Caveator's operations thereon. STEVE SRIBNEY and the Caveator. The lands affected by the said agreement are situated in the Province of Alberta and are described as follows: The North-West Quarter (NW 1/4) (LSD 12 DX) of Section Twenty-Four (24),

Township Fifty-Five (55), Range Six (6), West of the Fourth Meridian (H4M), in the Province of Alberta, as more fully described and contained in Certificate of Title No. 163-M-125.

EXCEPTING THEREOUT ALL MINES AND MINERALS.

being A

between

ģ.

90000

Section of the section of the section of นที่สินที่สารสินที่สุดที่ไปไปที่ ความหมาย e de la gradua de la gradia de la Esta de la gradia de Selandara di a de la la companya de la companya d estane a secondaria de la secondaria. Na secondaria de la second

en al caracteria

being the lends described in Cortilicate of Tills No.

163-M-125

standing in the register in the name of

Steve Sribney and it torbids the registration of any person as Transforce or ewner of, or of any instrument affecting the said estate or interest, unless the instrument or certificate of title, as the case may be, is expressed to be subject to lis claim.

IT APPOINTS 3300 The Dome Tower, 333 - 7th Avenue, S.W., Calgary, Alberta T2P 210, as the place at which notices and precoedings rolating herolo may be served.

Junor L Agont

Trevor W. Reidy, Landgian

IMAGE OF DOCUMENT REGISTERED AS:

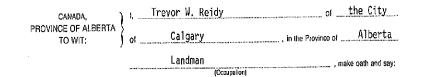
832171595

ORDER NUMBER: 51374664

ADVISORY

This electronic image is a reproduction of the original document registered at the Land Titles Office. Please compare the registration number on this coversheet with that on the attached document to ensure that you have received the correct document. Note that Land Titles Staff are not permitted to interpret the contents of this document.

AFFIDAVIT OF AGENT



1. THAT I am agent for the above-named Caveator.

 THAT I believe that the said Caveator has a good and valid claim upon the sold lands and I say that this Caveat is not being lited for the pupose of delaying or embarrassing any person interested in or proposing to deal therewilh.

SWORN before me at the _____City____ Calgary in the Province 4th Alberta this.... A.D. 19 83 July day of ANXIARX RUELE, COMMISSIONER FOR OATHS

CAVEAT FORBIDDING REGISTRATION

6/2

11100 Trevor W. Reidy, Landman

DONNA M. KLEEBAUM My Commission Expires July 2, 19

A.B3.0L18

321 71595

ω

DATED

· *

 $(-1)^{-1}$

File No. 1A 80853

CAVEAT FORBIDDING REGISTRATION (LSD 128)

NORTH ALBERTA LAND REGISTRATION DISTRICT TO THE REGISTRAR OF THE ...

TAKE NOTICE that __________, a body corporate having its head office at the City of Calgary, in the Province of Alberta, claims an estate or interest in and to the undermanlioned lands by virtue of

A.D. 19 .83 JUNE

Surface Lease Agreement for a period of twenty-five (25) years and renewable for further periods of twenty-five (25) years, containing 2.45 ac. / 0.992 ha. more or less, granting the Caveator the right to utilize the leased area for a wellsite being A and access road and other purposes and uses as are necessary or useful in connection with the Caveator's operations thereon. between

STEVE SRIBNEY

5

S. Same

Wards Forder El ana shi bernet sa b rel la francisco de la como de la n all anna an Arlanda an Arlanda. A bha an Arlanda Carlana ga chuir an Arlanda. Ar Arlanda an Arlanda Arlanda an Arlanda. un a caracteria de la companya en estas Companya de la companya de la companya de la companya de la companya de we then prove the

· 新教教教教会会会教育的主义。 · 法国际的 网络德国际的 医外外的 医小子

When State States and the

1923

n Altana (na 1954)

$$\label{eq:constraint} \begin{split} & \mathcal{L} = -\mathcal{L}_{\mathrm{ex}}^{\mathrm{constraint}} + \mathcal{L}_{\mathrm{ex}}^{\mathrm{constraint}} \mathcal{L}_{\mathrm{ex}}^{\mathrm{constraint}} + \mathcal{L}_{\mathrm{ex}}^{\mathrm{constraint}}$$

an in the standard states of the second states of the second states of the second states of the second states and the second states of the

-1409 (KRSS)

. .

2.1.5

and the Caveator. The lands affected by the said agreement are situated in the Province of Alberta and are described as follows:

> The North-West Quarter (NW 1/4) (LSD 12B) of Section Twenty-Four (24), Township Fifty-Five (55), Range Six (6), West of the Fourth Meridian (N4M), in the Province of Alberta, as more fully described and contained in Certificate of Title No. 163-M-125.

EXCEPTING THEREOUT ALL MINES AND MINERALS.

boing the lands described in Contilicate of Title No.

163-M-125

, standing in the registor in the name of

Steve Sribney_____ and Il forbids the registration of any person as Transforce or owner of, or of any instrument affocting the said ostate or interest, unless the instrument or certificate of tille, as the case may be, is expressed to be subject to its claim.

IT APPOINTS \$300 The Dome Tower, 333 - 7th Avenue, S.W., Calgary, Alberta T2P 2H8, as the place at which notices and proceedings relating hereto may be served.

June LI Keig Agoat

Trevor W. Reidy, Landman

IMAGE OF DOCUMENT REGISTERED AS:

832176826

ORDER NUMBER: 51374664

ADVISORY

This electronic image is a reproduction of the original document registered at the Land Titles Office. Please compare the registration number on this coversheet with that on the attached document to ensure that you have received the correct document. Note that Land Titles Staff are not permitted to interpret the contents of this document.

AFFIDAVIT OF AGENT Trevor W. Reidy the City CANADA, of ... PROVINCE OF ALBERTA Calgary TO WIT: Alberta in the Province of ol Landman make eath and say: (Occupation 1. THAT I am agont for the above-named Cayeater. THAT I believe that the said Caveater has a good and valid claim upon the said lands and I say that this Caveat is not being 2. filed for the pupose of delaying or embarrassing any person interested in or proposing to deal therewith, City SWORN beloto me al lho...... of Calgary in the Province un 1 of ... Trevor W. Reidy, Landman July day ol A.D. 19 83 WAXAX NOX KX COMMISSIONER FOR OATHS in and for the Province of Alberta m DONNA M. KLEEBAUM My Commission Expires July 2, 19 CAVEAT FORBIDDING REGISTRATION

N3. IUL 22

76826

1321

61 Ä

DATED

821 60 m

File No. 14 80859(a) CAVEAT FORBIDDING REGISTRATION (LSD TOCX)

TO THE REGISTRAR OF THE	NORTH	RTA LAND REGISTRATION DISTRICT
TAKE NOTICE that	PETROLEUM LIMITED	a body corporate having its a libe undermentioned leads building its
a certain Agreement dated this8t.h. day of	JUNE	

Surface Lease Agreement for a period of twenty-five (25) years and renewable for further periods of twenty-five (25) years, containing 1.00 ac. / 0.405 ha. more or less, granting the Caveator the right to utilize the leased area for a well-site and other purposes and uses as are necessary or useful in connection with being A between STEVE SRIBNEY

and the Cavealor.

The lands affected by the said agreement are situated in the Province of Alberta and are described as follows:

The North-West Quarter (NW 1/4) of Section Twenty-Four (24), Township Fifty-Five (55), Range Six (6), West of the Fourth Meridian (W4W), in the Province of Alberta, as more fully described and contained in Certificate of Title No. 153-M-125.

EXCEPTING THEREOUT ALL MINES AND MINERALS.

Steve Sribney and it forbids the registration of any person as Transferen or external, or of any instrument

affecting the nalideatate or interest, unless the instrument or contricule of bile, on the energy be, is a spreased to be subject to its claim.

IT APPOINTS 3360 The Darw Towar, 303 - 7th Avenue, S.W., Calgary, Alkeda 12(12)40, as the pince of which noices ned precedings

Junar Willy

Trever W. Roidy, Lakdman

IMAGE OF DOCUMENT REGISTERED AS:

832176830

ORDER NUMBER: 51374664

ADVISORY

This electronic image is a reproduction of the original document registered at the Land Titles Office. Please compare the registration number on this coversheet with that on the attached document to ensure that you have received the correct document. Note that Land Titles Staff are not permitted to interpret the contents of this document.

AFFIDAVIT OF AGENT CANADA. PROVINCE OF ALBERTA Trevorll. Reidy I, the City ot TO WIT: Calgary oſ , in the Province of Alberta Landman , make oath and say: 1. THAT I am agent for the above-named Caventor, THAT I believe that this said Caveator has a good and valid claim upon the said lands and I say that this Caveat is not being 2. kled for the pupose of delaying or embarrassing any person interested in or proposing to deal therewith. SWORN before me at the City of Calgary in the Province Alberta of this Mun July A.D. 19 83 Trevor W. Reidy, Landman day of ANTARA MARKACOMASSIONEN FON OATHS 183 JUL 22 DONNA M. KLEEBAUM My Commission Expires July 2, 19 3321 76830 CAVEAT FORBIDDING REGISTRATION A.D. 19 DATED

File No. 1A 80871 (a)

821

CAVEAT FORBIDDING REGISTRATION (LSD 15CX)

a certain Agreement dated this ______AD. 19.83 ______

Surface Lease Agreement for a period of twenty-five (25) years and renewable for further periods of twenty-five (25) years, containing 1.00 ac. / 0.405 ha. more or less, granting the Caveator the right to utilize the leased area for a wellsite and other purposes and uses as are necessary or useful in connection with between

STEVE SRIBNEY

and the Gavealor.

The lands affected by the said agreement are situated in the Province of Alberta and are described as follows:

The North-West Quarter (NW 1/4) of Section Twenty-Four (24), Township Fifty-Five (55), Range Six (6), West of the Fourth Meridian (W4M), in the Province of Alberta, as more fully described and contained in Certificate of Title No. 163-M-125.

EXCEPTING THEREOUT ALL MINES AND MINERALS.

bolog the lands described in Certificate of Tillo No. 163-M-125

Stave Sribney and it forbids the registration of any person as Translation or owner of, or of any instrument affecting the task entate or interest, unless the instrument or conflicte of life, as the case may be, to preservit to be address to as claim.

IT APPOINTS 3300 The Dome Tower, 333 - 7th Avecare, S.W., Celgary, Alberta 12P 2HB, as the place at which actices and proceedings relating herein may be served.

Junor W Ku Apon

standing in the register in the came of

Trovor W. Reidy, Londing

IMAGE OF DOCUMENT REGISTERED AS:

832177462

ORDER NUMBER: 51374664

ADVISORY

This electronic image is a reproduction of the original document registered at the Land Titles Office. Please compare the registration number on this coversheet with that on the attached document to ensure that you have received the correct document. Note that Land Titles Staff are not permitted to interpret the contents of this document.

of the City Trevor W. Reidy CANADA. E. PROVINCE OF ALBERTA , in the Province of Alberta Calgary TO WIT: ol Landman , make oath and say: (Occupation) THAT I am agent for the above-nerved Cavealor. ţ. 2. THAT I believe that the said Caveator has a good and valid claim upon the said lands and I say that this Caveat is not being lifed for the pupose of delaying or embarrassing any person interested in or proposing to deal therewith. SWORN before me al the City of Calgary in the Province 4th Alberta this of Trevor W. Reidy, Landny July A.D. 19 83 day of 101 - C 25 AUXINA MAXXXCOMMISSIONER FOR OATHS In and for the Province of Aberta DONNA M. KLEEBAUM My Commission Expires July 2, 19,42 77462 5225 CAVEAT FORBIDDING REGISTRATION 0 Q.A DATED 36

۰.

File No. 1A 80866

821

CAVEAT FORBIDDING REGISTRATION (LSD 138)

TO THE F	EGISTRAR OF THE	NORTH		TION DISTRICT
	CE that	DETROLEUM LINUTED	a body ou	morate having its
	prooment dated this <u>8th</u> day of Surface Lease Agreemer further periods of twe or less, granting the and access road and of connection with the Ca	JUNE ant for a period of t anty-five (25) years Caveator the right ther purposes and us	twenty-five (25) years s, containing 2.41 ac. to utilize the leased ses as are necessary o	AD.19.83. and renewable for / 0.977 ha. more larea for a wellsite
, botween	STEVE SRIBNEY			
and the Ca The lands (veator. affected by the said agreement are situ	lated in the Province of Alberta	and are described as follows:	

The North-West Quarter (NW 1/4) (LSD 13B) of Section Twenty-Four (24), Township Fifty-Five (55), Range Six (6), West of the Fourth Meridian (W4M), in the Province of Alberta, as more fully described and contained in

Certificate of Title No. 163-14-125.

EXCEPTING THEREOUT ALL MINES AND MINERALS.

bring the faults (lescabod in Certificate of Tale No. 163-14-125

, standing in the register in the name of

IT APPORTS 3000 The Dome Tower, 303 - 7th Avenue, B W , Calgary, Alberte T2P 240, no the place at which notices and proceedings relating hereto may be served.

Junor L Аррик

Trever W. Reidy, Languan

IMAGE OF DOCUMENT REGISTERED AS:

832177466

ORDER NUMBER: 51374664

ADVISORY

This electronic image is a reproduction of the original document registered at the Land Titles Office. Please compare the registration number on this coversheet with that on the attached document to ensure that you have received the correct document. Note that Land Titles Staff are not permitted to interpret the contents of this document.

AFFIDAVIT OF AGENT CANADA, Trevor W. Reidy L of the City PROVINCE OF ALBERTA TO WIT: Calgary , in the Province of Alberta Landman , make oath and say: (Oct 1. THAT I am agent for the above-named Caveator. 2. THAT I believe that the said Caveator has a good and valid claim upon the said lands and I say that this Caveat is not being lifed for the pupose of delaying or ombairassing any person interested in or proposing to deal therewith. SWORN before me at the _____City of Calgary in the Province ____Alberta_____ Qĺ , this ____4th ITUN. July Trevor W. Reidy, Lapaman day of A.D. 19 83 ATXX RETAX RECOMMISSIONER FOR OATHS in and for the Province of Alboria 83 TE 58, DONNA M. KLEEBAUM My Commission Expires July 2, 19.22 3321 77466 CAVEAT FORBIDDING REGISTRATION ņ, AD. DATED 34

1A 80865

File No.

821

CAVEAT FORBIDDING REGISTRATION (1sd 13A)

TO THE REGISTRAR OF THE NOR IN ALBERTA LAND REGISTRATION DISTRICT

a cartain Agreement dated this 8th day of JUNE A.D. 19.83.

Surface Lease Agreement for a period of twenty-five (25) years and renewable for further periods of twenty-five (25) years, containing 2.41 ac. / 0.977 ha. more or less, granting the Caveator the right to utilize the leased area for a wellsite and access road and other purposes and uses as are necessary or useful in connection with the Caveator's operations thereon.

STEVE SRIBNEY

and the Caveator.

The lands affected by the said agreement are situated in the Province of Alberta and are described as follows:

The North-West Quarter (NW 1/4) (LSD 13A) of Section Twenty-Four (24), Township Fifty-Five (55), Range Six (6), West of the Fourth Keridian (W4M), in the Province of Alberta, as more fully described and contained in Certificate of Title No. 153-H-125.

EXCEPTING THEREOUT ALL HINES AND MINERALS.

being the lands descebed in Certificate of Tele No.

in the name of the register in the name of

SLOVE Shipboy and a forbida the registration of any person as Transform or even of, or of any instrument affecting the said estate or interest, indexed the instrument or contribute of bits, as the case may be, is expressed to be subject to the claup.

163-N-125

IT APPOINTS 3300 The Dame Tower, 333 - 70) Avenue, 0 W., Calgary, Alberts 72P 216, as the place at which notices and placeordings relating houte may be served.

Junor White

Trever W. Reidy, Landmar

IMAGE OF DOCUMENT REGISTERED AS:

832179782

ORDER NUMBER: 51374664

ADVISORY

This electronic image is a reproduction of the original document registered at the Land Titles Office. Please compare the registration number on this coversheet with that on the attached document to ensure that you have received the correct document. Note that Land Titles Staff are not permitted to interpret the contents of this document.

Trevor W. Reidy CANADA, ŧ, PROVINCE OF ALBERTA or the City TO WIT: Calgary ٥ſ , in the Province of Alberta Landman , make calh and say. (Occupation) 1, THAT I am agent for the above-named Caveator. THAT I believe that the said Caveator has a good and valid claim upon the said lands and I say that this Caveat is not being 2, fied for the puperso of delaying or embarrassing any person interested in or proposing to deal literewith. City SWORN before me al the øI Calgary . In the Province Alberta ol this 4th July day of A.D. 19 83 Trevor W. Reidy, Longaman ANMAN ANAXY COMMISSIONER FOR OATHS 72 JUL 23 DONNA M. KLEEBAUM My Commission Expires July 2, 1929 8321 79782 ð ΑD S DATED

821 Mail

File No. 1A 80869

CAVEAT FORBIDDING REGISTRATION (LSD 14CX)

TO THE REGISTRAR OF THE NORTH ALBERTA LAND REGISTRATION DISTRICT

a cartain Agreement dated this ______ A.D. 19 ______ June _____ A.D. 19 ______ _ A.D. 19 _______ A.D. 19 _______ A.D. 19 _______ A.D. 19 ________ A.D. 19 _______ A.D. 19 _______ A.D. 19 _______ A.D. 19 ________A.D. 19 ________A.D. 19 ________A.D. 19 ________A.D. 19 _______A.D. 19 _______A.D. 19 _______A.D. 19 _______A.D. 19 _______A.D. 19 ________A.D. 19 _______A.D. 19 _______A.D. 19 ________A.D. 19 _______A.D. 19 _______A.D. 19 _______A.D. 19 _______A.D. 19 ______A.D. 19 _______A.D. 19 ______A.D. 19 ___

Surface Lease Agreement for a period of twenty-five (25) years and renewable for further periods of twenty-five (25) years, containing 2.41 ac. / 0.977 ha. more or less, granting the Caveator the right to utilize the leased area for wellsite and access road and other purposes and uses as are necessary or useful in connection with the Caveator's operations thereon.

STEVE SRIBNEY

and the Cavenilor.

The lands affected by the said agreement are situated in the Province of Alberta and are described as follows.

The North West Quarter (NW 1/4) (LSD 14CX) of Section TWenty-Four (24), Township Fifty-Five (55), Range Six (6), West of the Fourth Meridian (W4M), in the Province of Alberta, as more fully described and contained in Certificate of Title No. 163-N-125.

EXCEPTING THEREOUT ALL MINES AND MINERALS.

being the lands described in Comficute/of Title No

163-#-125

IT APPOINTS 3360 The Donio Toxer, 333 - 7th Avenue, 6 W., Galgary, Alverta T2P 216, as the place at which notices and proceedings talalog bando may be served.

June 1. King

Trovor W, Reidy, Landkan

IMAGE OF DOCUMENT REGISTERED AS:

832179786

ORDER NUMBER: 51374664

ADVISORY

This electronic image is a reproduction of the original document registered at the Land Titles Office. Please compare the registration number on this coversheet with that on the attached document to ensure that you have received the correct document. Note that Land Titles Staff are not permitted to interpret the contents of this document.

CANADA,	<u>}</u>	Trevor W. Reidy	of	
PROVINCE OF ALBERTA TO WIT:	} of	Trevor W. Reidy Calgary		Alberta
		Landman		ake oath and say:

1. THAT I am agent for Inc above-named Caveator.

THAT I believe that the said Caveater tias a good and valid clasm upon the said lands and it say that this Caveat is not being 2. filed for the puposo of delaying or emberrarsing any person interested in or proposing to dual therowith,

/ mon

ad

Cily SWORN before me at the of Calgary in the Province Alberta 0! Trevor II. Reidy, Landman, A.D. 19 83. July day of ANXINANXXXX, COMMISSIONER FOR OATHS IN ANXINANXXX, COMMISSIONER FOR OATHS IN and but the Province of Azerta

DONNA M. KLEEDAUM My Comreission Expires July 2, 19, 29

FORBIDDING REGISTRATION

83 JUL 27 8321 79786

A.D. 19

DATED i د اہ

File No. 1A 80870

821

CAVEAT FORBIDDING REGISTRATION (LSD 140X)

TO THE REGISTRAR OF THE NORTH ALBERTA LAND REGISTIVATION DISTRICT

a contain Agroement dated this 8th day of JUNE AD 19.83. Surface Lease Agreement for a period of twenty-five (25) years and renewable for Further periods of twenty-five (25) years, containing 2.41 ac. / 0.977 ha. more boing A or less, granting the Caveator the right to utilize the leased area for a wellsite and access road and other purposes and uses as are necessary or useful in connection with the Caveator's operations thereon.

botween STEVE SRIBNEY

and the Caveator.

The fands affected by the said agreement are situated in the Province of Alberta and are described as follows:

The North-West Quarter (NW 1/4) (LSD 14DX) of Section Twenty-Four (24),

Township Fifty-Five (55), Range Six (6), West of the Fourth Meridian (W4M),

in the Province of Alberta, as more fully described and contained in

Certificate of Title No. 163-M-125.

EXCEPTING THEREOUT ALL MINES AND MINERALS.

ntheciting the solid estable or interest, unless the restrument or contribute of title, as the case may be, is expressed to be subject to its claim.

IT APPOINTS 3360 The Dome Tower, 333 - 70 Avenue, 8 W., Celgory, Alberta T2P 2HD, as the place at which notices and proceedings relating horse may be served.

DATED mis Ath. day of dilly AD 10 83

Junan K Kud

Trevor W. Boldy, Landsan


IMAGE OF DOCUMENT REGISTERED AS:

832181878

ORDER NUMBER: 51374664

ADVISORY

This electronic image is a reproduction of the original document registered at the Land Titles Office. Please compare the registration number on this coversheet with that on the attached document to ensure that you have received the correct document. Note that Land Titles Staff are not permitted to interpret the contents of this document.



1. THAT I am agent for the above-named Caveator.

 THAT I believe that the said Caveator has a good and valid claim upon the said tands and I say that this Caveat is not being filed for the pupose of delaying or embarrassing any person interested in or proposing to deat therewith.

City SWORN before me at the ... of Calgary in the Province 4th Alberta lhis of Trevor W. Reidy, Landma A.D. 19 ...8.3... 'nn Jarja' day of ANCRAWOLEXICOMMISSIONER FOR OATHS in and for the Province of Alberta

DONNA M. KLEEBAUM My Commission Expires July 2, 19 22,

CAVEAT FORBIDDING REGISTRATION 0

'83 JUL 28

878

81

3.3.2.1 A.D.19

DATED

821 60 03

File No. 1A 80868

CAVEAT FORBIDDING REGISTRATION

NORTH ALBERITA LAND REGISTRATION DISTRICT TO THE REGISTRAR OF THE DOME PETROLEUM LIMITED , a body corporate having its TAKE NOTICE that head office at the City of Calgary, in the Province of Alberta, claims an estate or interest in and to the undermentioned lands by virtue of JUNE A.D. 19 <u>83</u> . a certain Agreement dated this ____8th: day of __ Surface Lease Agreement for a period of twenty-five (25) years and renewable for further periods of twenty-five (25) years, containing 2.54 ac. / 1.031 ha. more or less, granting the Caveator the right to utilize the leased area for a wellsite being A and access road and other purposes and uses as are necessary or useful in connection with the Caveator's operations thereon. between STEVE SRIBNEY and the Caveator. The lands effected by the said agreement are situated in the Province of Atberta and are described as follows: The North-West Quarter (NW 1/4) (LSD 14B) of Section Twenty-Four (24), Township Fifty-Five (55), Range Six (6), West of the Fourth Meridian (W4M), in the Province of Alberta, as more fully described and contained in Certificate of Title No. 163-M-125. EXCEPTING THEREOUT ALL MINES AND MINERALS. Sec. 15 163-14-125 standing in the ragistor in the name of being the lance described in Cortificate of Title No. .. nifoeling the sald cointe or interast, unless the instrument or certificate of this, as the case may be, is expressed to be subject to its claim, IT APPOINTS 3300 The Dame Tower, 833 - 7th Avenue, 8.W., Calgary, Alberta T2P 2HD, as the place at which notices and proceedings rotating herete may be curved.

Jun U

Trovor W. Roldy, Kindman

IMAGE OF DOCUMENT REGISTERED AS:

852100750

ORDER NUMBER: 51374664

ADVISORY

This electronic image is a reproduction of the original document registered at the Land Titles Office. Please compare the registration number on this coversheet with that on the attached document to ensure that you have received the correct document. Note that Land Titles Staff are not permitted to interpret the contents of this document.

1. THAT I am agent for the above-named Cavealor.

 THAT I believe that the said Caveator has a good and valid claim upon the said lands and i say that this Caveat is not being filed for the pupose of delaying or embarrassing any person interested in or proposing to deal therewith.

.. ol -Calgary-... in the Province DÍ this Alberta \mathcal{D} a A.D. 19 <u>B5</u>.... day of 1 BEEFEL - HUMBERLOW ARY PUBLIC/COMMISSIONER FOR OATHS in and for the Province of Alberta

LYNDA R. BERRY-DINSMORE •My Appointment Expres November 8, 19.....

James D. Taylor

12 YAN 28. 19 * _문 AD. 00750 8521 16 May DATED

S

CAVEAT FORBIDDING REGISTRATION

J.

R

DOME FETROLEUM LIMITED P.O. BOX 200 CALGARY, ALBERTA T2P 2H8

CAVEAT FORBIDDING REGISTRATION

TO THE RE	THE REGISTRAR OF THE NORTH ALBERTA LAN		ND REGISTRATION DISTRICT	
TAKE NOTIC head office at	E that	terest in and to the undermentioned	porate having its lands by virtue of	
a certain Aga	eement dated this <u>7th</u> day of <u>MAY</u> Surface Lease Ag <u>reemen</u> t for a period of	Twenty-five (25) year:	A.D.19g5 and renewable	
being A	for further periods of twenty-five (25)	years containing .59a	. more or	
Doug r.	less for an access road.			
between				
and the Cave	STEVE SRIBNEY mator.			

The lands affected by the said agreement are situated in the Province of Alberta and are described as follows:

The North West Quarter of Section Twenty Four (24), Township Fifty Five (55), Range Six (6) West of the Fourth Meridian in the Province of Alberta as more particularily described in Certificate of Title #163 - M - 125 \checkmark

EXCEPTING THEREOUT ALL MINES AND MINERALS

£

being the lands described in Certificate of Title No. <u>163-M-125</u>, etanding in the register in the name of

IT APPOINTS 3300 The Dome Tower, 333 - 7th Avenue, S.W., Calgary, Alberta T2P 2H8, as the place at which notices and proceedings relating horeto may be served.

L

Jamos D. Taylor Sonior Landman



May 17, 2023

Helen Sribney c/o Brian Sribney as Trustee

Dear Sir & Madam:

Re: Surface Lease Agreement dated June 8, 1983 Twp 55 Rge 6 W4M NW 24 Wellsite/Access Road 14-24-55-6W4 CNRL File: 1025057

Please be advised that Canadian Natural Resources Limited hereby surrenders and terminates its interest in the referenced Agreement pursuant to the location as it has been reclaimed since December 21, 2009 as per Alberta Energy Regulatory.

Please also be advised no further rental payments will be forwarded to you and our caveat will be withdrawn from your title.

Thank you for your cooperation in the past. Should you have any questions pertaining to the above, please contact the undersigned at 780-826-0081.

Yours truly,

CANADIAN NAJURAL RESOURCES LIMITED

Part

Area Landman Evan Namur

/jv



February 27, 2024

HELEN S SRIBNEY C/O BRIAN SRIBNEY AS TRUSTEE

NOTIFICATION OF WELL ABANDONMENT

Well:	License:	CNR File:	
103112405506W400	AB0104022	1025227	
105112405506W400	AB0104076	1025229	
104112405506W400	AB0104075	1025228	
100122405506W400	AB0092433	1023817	
103122405506W400	AB0104071	1025232	
102122405506W400	AB0104070	1025230	
104132405506W400	AB0103868	1025235	_
100132405506W400	AB0086887	1023673	
102132405506W400	AB0103969	1025233	
103132405506W400	AB0103869	1025234	
102142405506W400	AB0103970	1025236	
100142405506W400	AB0092436	1023818	
103152405506W400	AB0103823	1025239	

Canadian Natural Resources Limited "Canadian Natural" is in the process of scheduling the abandonment and reclamation of the above mentioned well site and access road. The reclamation activity will continue until a reclamation certificate is issued. As Canadian Natural has a large inventory of wells to abandon and reclaim, it is likely that these operations will occur during the farming season.

The subsurface abandonment work will be performed to Alberta Energy Regulator (AER) standards and the surface reclamation component will conform to standards outlined by the Environmental Protection and Enhancement Act as governed by Alberta Energy Regulator (AER). Further information on the abandonment and reclamation process follows:

- A service rig will abandon the well and all surface facilities will be removed from the site, if not already done.
- Following abandonment, a qualified representative of CNRL will assess the site and develop a reclamation program based on the findings. If you wish, these programs will be discussed with you and we invite your comments. The program for this site will be scheduled into CNRL's overall reclamation program.
- When the reclamation work or period of monitoring is complete our representative will do a site assessment to evaluate soil depths and composition, vegetative growth and landscape characteristics (i.e. drainage). In order to complete this work off-lease soil samples referred to as control points will have to be taken. If these samples are going to be taken during the crop season we will be contacting you to make arrangements. If the crop is not present we will proceed with this work.
- After the reclamation work is complete we may propose an amendment to the Surface Lease to reflect the removal of the adverse effect. The amending
 agreement provides compensation for possible losses you may incur until the reclamation certificate is issued.
- When our representative determines that the site meets the government's wellsite reclamation criteria, we will apply to the AER for a reclamation certificate. A copy of the application for the reclamation certificate will be forwarded to you at that time.
- Upon receipt of a reclamation certificate we will surrender the lease, withdraw and discharge the caveat from the title and all future compensation, payable under the terms of the surface lease, will cease. A letter advising you of our surrender of the lease will be sent to you.

Further, you may have the right to appeal the issuance of the reclamation certificate to the AER. Also, we may have the right to appeal if the reclamation inspector refuses to issue the reclamation certificate.

Please direct any questions to the undersigned at (780) 871-7801. Thank you for your cooperation in these matters.

Yours truly, CANADIAN NATURAL RESOURCES LIMITED

Jayson Tetz Surface Landman/Stakeholder Relations

Canadian Natural Resources

Suite 2500, 855 – 2 Street SW Calgary, Alberta, Canada T2P 4J8 T 403.517.6700 F 403.517.7350 www.cnrl.com